

King County Shoreline Master Program

2019 Periodic Review - Outreach and Engagement Summary

Introduction

King County initiated the 2019 Periodic Review of its Shoreline Master Program (SMP) with a Public Participation Plan that encouraged early and continuous public participation. Review of the SMP occurs in two phases. Development and review of the Executive's proposal is the first phase. Legislative review through the King County Council occurs in the second phase. This report summarizes the outreach and engagement for the first phase (Executive's proposal).

As stated in the Public Participation Plan, the County had the following goals for public participation:

- Provide interested parties with timely information, an understanding of the process, and multiple opportunities to review and comment on proposed amendments to the SMP.
- Actively solicit information from residents, property owners and stakeholders about their concerns, questions and priorities for the Periodic Review process.
- Reach underserved and underrepresented residents and communities to ensure public input is fully representative of all that are served by King County.
- Encourage interested parties to informally review and comment on proposed changes to the SMP throughout the process and provide those comments to decision makers.
- Provide forums for formal public input at project milestones prior to decision-making by local officials.
- Consult and consider recommendations from neighboring jurisdictions, federal and state agencies, and Tribes.

Outreach

King County employed a variety of methods to let people know about the 2019 Periodic Review and provide information about how to participate. Outreach focused on the comment period from November 1 – November 30, 2018.

Postcards were mailed to all shoreline property owners based on Assessor's information. This included over 9000 unique addresses. A few stakeholders were also mailed postcards if the County did not have an email address for these contacts. Attachment 1 shows a copy of the postcard used in



- the mailing. Please note that some postcards were returned as undeliverable by the Post Office.
- King County sent email messages that included an electronic version of the postcard as an attachment and the same information by text in the body of the email (see Attachment 2). Messages were sent to project stakeholders, as shown in Attachment 3, and to other potential interested parties on existing King County email lists through the GovDelivery System. Messages delivered this way had an open rate of approximately 35%. 80 members of the Vashon Groundwater Protection Committee distribution list were sent an email. Over 6,600 potentially interested parties that subscribe to the Unincorporated Area mailing list received a message. Please note that about 20% of the subscribers to the Unincorporated Area mailing list had opted into text messages instead. Therefore, they received a text message with a link in lieu of an email. The open rate was about 28% for emails to the Unincorporated Area mailing list.
- The County released a series of messages on social media including Facebook, Twitter, and Nextdoor. Messages were crafted to reach general audiences, as well as targeted audiences. Targeted audiences included residents of Vashon-Maury Island and organizations potentially interested in net pens (Tribes, environmental organizations, and recreational fishing groups). Statistics from these platforms showed that message content was viewed approximately 27,000 times. Twitter messages had the greatest reach, with individual messages reaching between 1,700 to 4,900 people. Facebook messages reached between approximately 240 820 people each. Nextdoor messages, which were targeted to Vashon and Maury Islands, reached approximately 150-200 each. Attachment 4 documents the social media outreach plan.

Engagement

During the comment period, King County used a variety of methods and tools to facilitate public information, review, and engagement.

- The Executive set up a webpage as a repository for all information about the 2019 Periodic Review including information about the proposal, options for comment, and important dates and deadlines. The website is: www.kingcounty.gov/shorelines. It also included a link to the King County Connects page where participants could answer survey questions and leave direct comments on the proposal.
- A public meeting was held at Vashon High School on November 17 from 10 a.m. to 12 p.m. for people to learn more about the proposal and make comments. The public meeting included a presentation as well as two open periods where participants could review display materials and talk with County staff. Comments could be submitted by comment sheet or electronically at this meeting (there was a station with computers available for electronic comment submittal). Display materials used at the meeting are shown in Attachment 5. The King County Engagement Report from the event is shown in Attachment 6.
- King County developed a storymap to help interested parties understand the proposed changes to the SMP. The storymap featured interactive maps and content with narrative elements that guided the participants through key topics. This was intended to provide context and explanation in a userfriendly format to improve understanding. The storymap was available on the project webpage. A version of the storymap with embedded survey questions was also placed on the King County

Connects page where the County solicits feedback on a variety of issues and topics.

One-page handouts were provided at both the public meeting and on the project website to provide concise information on the proposal and let people know how to comment. Attachment 7 shows the one-page handouts used by the County.

Attachments

Attachment 1. SMP Postcard



SHORELINE MASTER PROGRAM 2019 PERIODIC REVIEW King County is performing a periodic review of its Shoreline Master Program, as required by the Washington State Shoreline Management Act. The review ensures the SMP is consistent with changes in state laws. King county is alo proposing regulatory changes for net pens and evaluating how to address increased risks and hazards related to sea level rise.

Please join us in person or online to learn more about the proposed changes.



PUBLIC MEETING

November 17 | 10 am-12pm Vashon Island High School 9600 SW 204th St, Vashon, WA 98070



SHARE YOUR COMMENTS

By November 30, 2018

All comments received will become part of the record. Submit comments:



In person: at the public meeting on the front



Online: kingcounty.gov/shorelines



Email: permittinglegislation@kingcounty.gov

Phone: 206-263-3000



Mail:

2019 Shoreline Master Program Review King County Deptartment of Permitting and Environmental Review 35030 SE Douglas Street, Suite 210 Snoqualmie, WA 98065



Department of Transportation Office of Communications KSC-TR-0824 201 S. Jackson St. Seattle, WA 98104-3856 PRST STD US POSTAGE PAID Seattle, WA Permit No 6966

Attachment 2. Sample Email Text

Sample Email Text

King County is performing a periodic review of its Shoreline Master Program (SMP), as required by the Washington State Shoreline Management Act. The review ensures the SMP is consistent with changes in state law. King County is also proposing regulatory changes for net pens and evaluating how to address increased risks and hazards related to sea level rise. To learn more, visit the SMP website where you can learn more, review proposed changes, and make comments: kingcounty.gov/shorelines.

There will also be a public meeting where you can learn more information and make comments. The meeting is scheduled for:

November 17/10 am - 12 pm/Vashon Island High School

9600 SW 204th St, Vashon, WA 98070

Please see the attached postcard for additional information on how you may submit comments. Comments must be submitted by November 30, 2018. This may be the only notification you receive about this process.

Attachment 3. Email list of Stakeholders

Central Puget Sound Watershed

Chelan County

Citizen's Alliance for Property Rights

City of Algona

City of Auburn

City of Bellevue

City of Black Diamond

City of Bothell

City of Burien

City of Carnation

City of Clyde Hill

City of Covington

City of Des Moines

City of Duvall

City of Enumclaw

City of Federal Way

City of Issaquah

City of Kenmore

City of Kent

City of Kirkland

City of Lake Forest Park

City of Maple Valley

City of Medina

City of Mercer Island

City of Milton

City of Newcastle

City of Normandy Park

City of North Bend

City of Pacific

City of Redmond

City of Renton

City of Sammamish

City of SeaTac

City of Seattle

City of Seattle

City of Shoreline

City of Snoqualmie

City of Tukwila

City of Woodinville

Coastal Conservation Association Washington

Coastal Conservation Association Washington - Sno-King Chapter

Coastal Trollers Assocation

Community Alliance to Reach Out and Engage

Conservation Northwest

Defenders of Wildlife

Duwamish River Cleanup Coalition

ECOSS

Fall City Community Association

Four Creeks Unincorporated Area Council

Friends of Bass Lake

Friends of Cottage Lake

Futurewise

Greater Maple Valley Unincorporated Area Council

Green Valley/Lake Holm Association

King Conservation District

King County Agriculture Commission

King County Community Service Area Program

King County Metro

King County Rural Forest Commission

Kitsap County

Kittitas County

Lake Geneva Lake Management District

Master Builders Association of King and Snohomish Counties

Mid Sound Fisheries Enhancement Group

Muckleshoot Tribe

National Oceanographic and Atmospheric Administration – Fisheries Division

National Water Quality Assessment Program - Puget Sound Basin

North Highline Unincorporated Area Council

Northwest Sportfishing Industry Association

Pacific Coast Shellfish Growers Association

Pacific Coast Federation of Fishermen's Associations

Pierce County

Puget Sound Anglers

Puget Sound Anglers - Eastside Chapter

Puget Sound Anglers - Gig Harbor/Tacoma Chapter

Puget Sound Anglers - South Puget Sound Chapter

Puget Sound Energy

Puget Sound Nearshore Ecosystem Restoration Project

Puget Sound Partnership

Puget Sound Restoration Fund

Puget Soundkeepers Alliance

Puyallup Tribe

Recreational Boating Association of Washington

Save Our Wild Salmon

SeaDoc Society

Seattle Hotel Association

Seattle Public Utilities

Seattle Restaurant Alliance

Sierra Club - Washington State Chapter

Skyway Solutions

Snohomish County

Snoqualmie Tribe

Snoqualmie Valley Water Improvemnet District

Sound Action

Sound Salmon Solutions

South Puget Sound Salmon Enhancement Group

Stillaguamish Tribe

Suquamish Tribe

Surfrider Foundation - Seattle Chapter

Taylor Shellfish

The Nature Conservancy

Town of Beaux Arts Village

Town of Hunts Point

Town of Skykomish

Town of Yarrow Point

Trout Unlimited

Trout Unlimited - Edmunds Chapter

Trout Unlimited - Green-Duwamish Chapter

Trout Unlimited - Kitsap-Olympic Peninsulas

Trout Unlimited - Northshore Chapter

Trout Unlimited - Sky Valley Chapter

Trout Unlimtied - Bellevue- Issaquah Chapter

Tulalip Tribes

Tulalip Tribes

Upper Bear Creek Community Council

US Army Corps of Engineers

US Environmental Protection Agency, Region 10 - Puget Sound

Vashon Land Trust

Vashon Park District

Vashon Water District 19

Vashon-Maury Island Beachcomber

Vashon-Maury Island Chamber of Commerce

Vashon-Maury Island Groundwater Committee

Voice of Vashon

Washington BlueGreen Alliance

Washington Environmental Council

Washington Fly Fishing Club

Washington State Department of Archaeology and Historic Preservation

Washington State Department of Commerce

Washington State Department of Ecology

Washington State Department of Ecology

Washington State Department of Fish and Wildlife

Washington State Department of Natural Resources

Washington State Department of Natural Resources

Washington State Department of Natural Resources - Aquatic Resources Division

Washington State Department of Natural Resources - South Puget Sound Region

Washington State Department of Transportation – Northwest Region

Washington State Department of Transportation – Northwest Region

Washington State Recreation and Conservation Office

Washington Water Trust

West Hill Community Association

White Center Community Development Association

WildFish Conservancy Northwest

WRIA 10 White River

WRIA 15 - West Sound Watersheds Council

WRIA 7 - Snohomish Basin Salmon Recovery Forum

WRIA 7 - Snoqualmie Watershed Forum

WRIA 8 - Salmon Recovery Council

WRIA 8 - Salmon Recovery Council

WRIA 9 - Watershed Ecosystem Forum


Attachment 4. Social Media Messaging Plan

Date	Purpose	Audience/Format	Content	Message				
11/1	Project launch: comment period open, community meeting dates	General: Facebook, Twitter	Map of shoreline jurisdiction.	King County is reviewing its Shoreline Master Plan for compliance with changes in state and local laws. Find out more and submit comments by November 30: kingcounty.gov/shorelines. #KingCountyShorelines				
11/2	Considering changes for net pens: comment period	Targeted on Facebook, Twitter: Futurewise Nature Conservancy Washington Environmental Council WildFish Conservancy Northwest Puget Soundkeepers Alliance Muckleshoot Tribe Suquamish Tribe Puyallup Tribe Snoqualmie Tribe Stillaguamish Tribe Tulalip Tribes Washington Fly Fishing club Trout Unlimited	Video from "Clean Water, Healthy Habitat Agenda"	King County is considering changes to net pen rules for Quartermaster Harbor as part of the Executive's Clean Water, Healthy Habitat agenda. Learn more: kingcounty.gov/shorelines. #KingCountyShorelines Facebook add on: tag all contacts in the table below that allow themselves to be tagged. Twitter add on: tweet directly at the organizations listed in the table below.				
11/7	Seeking input of future regulatory changes related to Sea level rise.	General: Facebook, Twitter	Sea level rise graphic.	King County wants to engage residents about the growing risks of sea level rise to prepare for policy and regulatory changes in 2020. Learn more: kingcounty.gov/shorelines. #KingCountyShorelines				
11/12	Public meeting coming soon: date and place	General: Facebook, Twitter; targeted to VMI on Nextdoor	PDF of postcard front.	Join us at 10 am on Saturday November 17 th at Vashon Island High School to learn more about updates to the SMP and to talk about future sea level rise. More				

Date	Purpose	Audience/Format	Content	Message
				information: kingcounty.gov/shorelines.
				#KingCountyShorelines
				Nextdoor: Target to Vashon/Maury Island neighborhood networks.
11/19	Recap of public meeting, comment online	General: Facebook, Twitter; targeted to VMI on Nextdoor	Picture of public meeting.	Did you miss Saturday's open house? You can still learn about proposed changes to the Shoreline Master Program and leave comments: kingcounty.gov/shorelines. #KingCountyShorelines
11/26	Reminder: comment period closing soon	General: Facebook, Twitter	Shoreline-related photo.	What are your thoughts on the proposed changes to King County's Shoreline Master Program? Be sure to tell us by November 30 th : kingcounty.gov/shorelines. #KingCountyShorelines
11/27	Last chance to comment on proposed net pen changes: comment period closing, go see website	Targeted on Facebook, Twitter: Futurewise Nature Conservancy Washington Environmental Council WildFish Conservancy Northwest Puget Soundkeepers Alliance Muckleshoot Tribe Suquamish Tribe Puyallup Tribe Stillaguamish Tribe Tulalip Tribes Washington Fly Fishing club Trout Unlimited	Net pen change map.	Last chance! You have until November 30 to comment on proposed net pen rules for Quartermaster Harbor: kingcounty.gov/shorelines. #KingCountyShorelines Facebook add on: tag all contacts in the table below that allow themselves to be tagged. Twitter add on: tweet directly at the organizations listed in the table below.

Date	Purpose	Audience/Format	Content	Message
11/29	Final reminder: comment period closing	General: Facebook, Twitter	Shoreline-related photo.	Last chance to share your thoughts on the proposed changes to the Shoreline Master Program. The comment period closes tomorrow, November 30: kingcounty.gov/shorelines #KingCountyShorelines

Attachment 5. Open House Boards



MEETING AGENDA

10:00 - 10:30 Open House

10:30 - 11:00 Presentations

11:00 - 11:15 Questions and Answer Session

11:15 - 11:45 Open House





UPDATE PROCESS AND SCHEDULES

King County Shoreline Master Program (SMP) 2019 Periodic Update

	20	118		2019									
September	October	November	December	January	February	February March April May				July			
King County Ex develops draft; SMP Update	ectave	Public review and comment period on draft proposal	+ Senda propor	ic comments	Provides put Amends the I	Executive's prop	portunities, inc		hearing	King County submits adopted 2019 SMP Update to Department of Ecology for final approval			

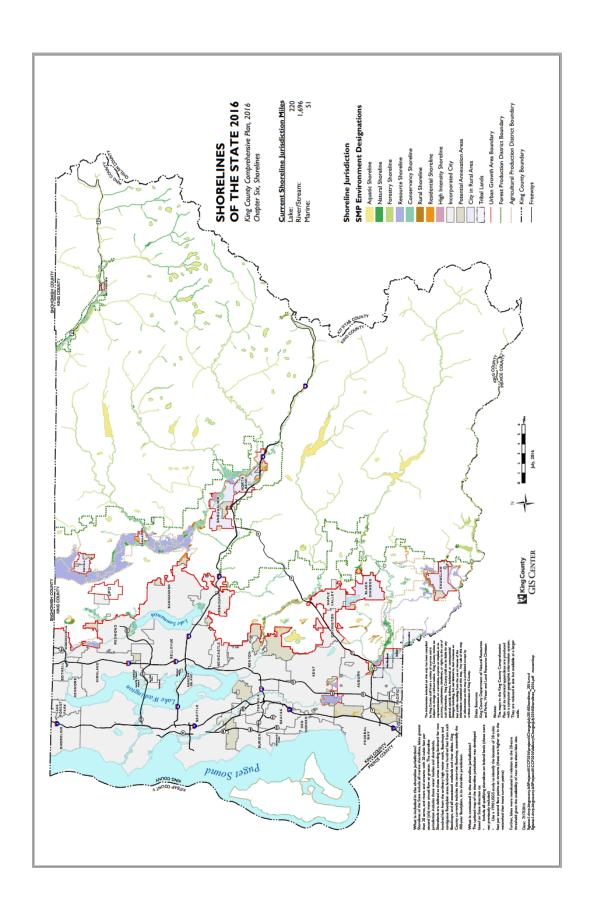


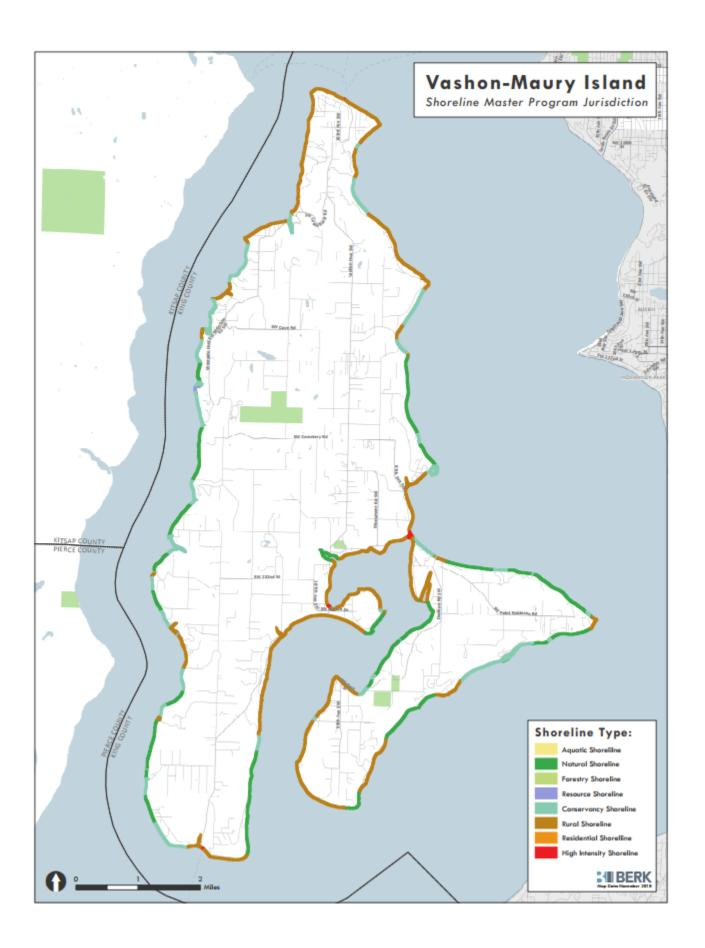
2020 King County Comprehensive Plan

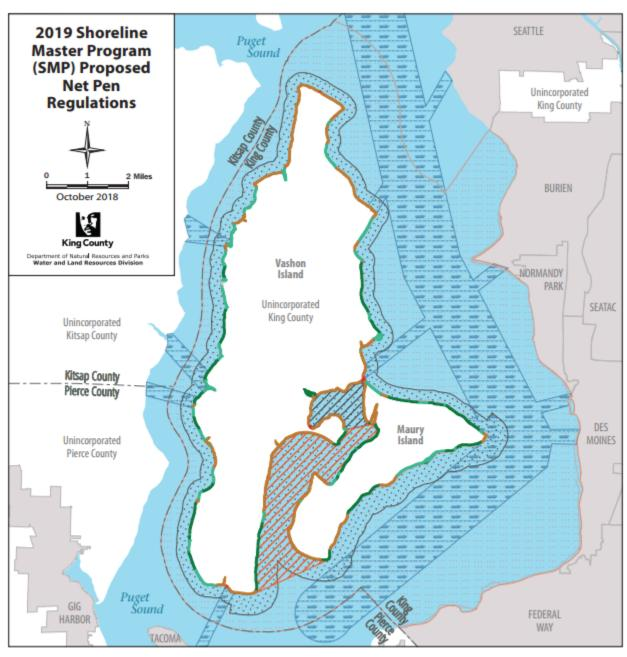
	2018				2019												2020					
Oc	et	Nov	Dec	Jan Feb Mar Apr May Jun							Aug	Sep	Oct	Nov	Dec	Jan	Jan Feb Mar Apr May J					
• Di W Ci • Si Ci	Oct Nov Dec King County Executive: - Develops Scope of Work (SOW) for 2000 Comprehensive Plan - Sends SOW to King County Council for neview and possible adoption		pe of or 2020 e Plan i King il for	Council: • Review Execut propos • Ameno propos • Adapts	es tive's sal ds the sal	ргорове	ed 2020 0	ops draft Comprehe dopted S		Public review and comm -ent period on draft prop- oxal	publicom: Refir propr Send propr Cour	rents es sual s sual to soll for w and ble	+ Provi + Amer	ews Exec ides pub nds the E	secutive'	ent opp	ud			blic hear		











SMP Environmental Designations







Forestry

Resource

Conservancy

Rural

Residential

High Intensity

Existing Prohibitions

Commercial Salmon Net Pens

Along Shorelines with a SMP Natural Designation

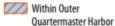
Within 1500 feet of Ordinary High Water Mark and Within the Maury Island Aquatic Reserve

Fish Net Pens

Within Inner Quartermaster Harbor

Proposed Prohibitions

Fish Net Pens



Non-Native Marine Finfish Aquaculture

Within Areas of Puget Sound Under King County Jurisdiction

Existing uses that likely conflict with net pens

Navigation Lanes and Undersea Cable/ Pipeline Crossings

CITY Incorporated Area

County Unincorporated Area

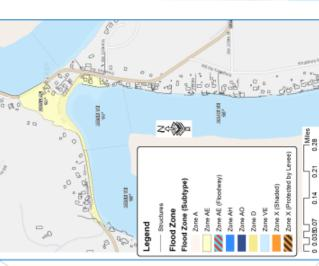
– – County Boundary

Sea Level Rise – Future Areas of Concern

development in unincorporated King County. The county is currently scoping 2020 Comprehensive Plan, which guides amendments to the King County

Vashon Island

share most current information on projected about how to address sea level rise risks and sea level rise, and engage county residents There are growing risks of sea level rise to homes, businesses, and infrastructure in coastal areas. King County would like to hazards as part of the upcoming 2020 Comprehensive Plan update.



county.gov/services/environment/water-and-land/flooding/maps/flood-insurance-rate-maps.aspx Portion of Vashon-Maury Island, Portage area, shown with the preliminary flood zone mapping. Structures (buildings, fences, walls) are shown in this area relative to the hazard zone. For additional info: www.king

Sea Level Rise

Over the next 50 years, sea levels are expected to rise by impacts to shoreline properties on Vashon-Maury Island Without intervention, this is likely to cause a number of two to three feet, and by three to five feet by 2100. such as:

- Increased coastal erosion
- Salt water intrusion into fresh water wells and aquifers
- Increased flooding and failure of on-site septic systems
 - Loss of intertidal habitat

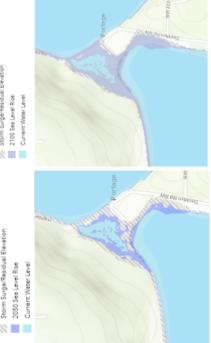
For more information about sea level rise:

https://www.kingcounty.gov/services/erwironment/climate/strategies/strategic.


https://cig.uw.edu/resources/special-reports/sea-level-rise-in-washington-state-a

2018-assessment/

Storm Surge/Residual Elevation 2100 Sea Level Rise SLR Zones for 2100 SLR Zones for 2050



Vashon-Maury Island

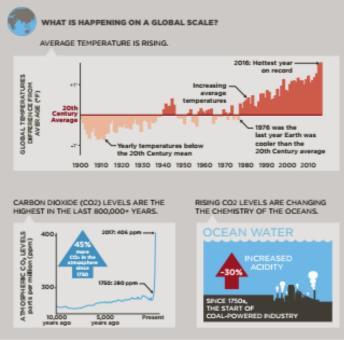


OCTOBER 2017


CONFRONTING CLIMATE CHANGE


WHAT DOES IT MEAN FOR KING COUNTY?

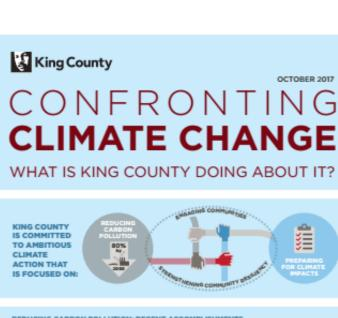



















ENGAGING COMMUNITIES AND PARTNERS WORKING TOWARDS EQUITABLE OUTCOMES

Attachment 6. King County Engagement Report



Engagement Report

Date | time 17 November, 10-1200pm | Meeting host or sponsor DPER, Vashon Island High School

In Attendance

1000am start. About 21 residents in attendance. King County Employees in attendance: Melissa Bailey, Policy Advisor, CM McDermott's office; Christine Jensen, Government Relations/policy analyst, DPER; Kollin Higgins, Environmental Scientist IV, DNRP; Jim Simmonds, Supervisor, Water Quality Unit, DNRP; Lara Whitely Binder, Climate Preparedness Specialist, DNRP; Greg Rabourn, Vashon Basin Steward, DNRP; Brent Champaco, Communications Specialist, DLS; Jerry Pionk, Communications Manager, DLS

Key Themes or observations

Residents had a variety of issues and seemed to be well engaged during the open house portion. There was little Q/A but a few residents did fill out comment cards or engage afterwards. The rising sea levels were understood and some residents expressed shock that we projected 3-5 feet by the end of the century.

Comments/Questions asked

- DPER gave overview of process, topics covered at open house, etc.
- Jim Simmonds with WLRD covered the effects of climate change along shorelines
 - -County conducting comprehensive sea level rise study
 - -Estimated that "king tides" will bring water 3-5 feet closure to structures along the waterfront by the end of the century
 - -The rising sea levels pose problems for structures such as flooding, which could contaminate water supplies with salt water. In terms of septic systems, there's the risk of septic water contaminating the ecosystem of Puget Sound. There's also the problem of rising sea levels causing bluffs to erode quicker.
- Kollin Higgins with WLRD spoke about salmon recovery
 - -Discussed recent decision by state that prohibits non-native fish cannot be in the native aquaculture of Puget Sound, specifically by net cages out in the open water. Presents problems such as diseases, food gathering on the Puget Sound floor, escapees, etc.
 - -Went over King County's history of trying to regulate net pens, as well as what it will do through this process.
- Crowd feedback
 - -During Jim's presentation, one woman said the county should focus specifically on the septic program before anything else. "I think the septic tank program needs to be addressed immensely,", "do

something like we did in Bunker Hill," "...King County has dumped more waste into (the Sound) as anyone else..."

-Craig Clikum (sp) reminded county that residents with shoreline property view them as assets, and that the county keeps that in mind as it goes through the SMP process over the next year. Acknowledges that the county and property owners share a common interest and that he appreciates being included in the conversation. Also gave kudos to the Roads division for recent work.

-Post-event, one resident raised "What is chance we will raise bulkheads? Can we influence that decision?" She was given a comment card to submit to the SMP team.

Due outs/Follow-up/Other notes

-No significant due outs from this event.

Attachment 7. One-page Handouts



SHORELINE MASTER PROGRAM 2019 PERIODIC REVIEW

Alignment with State Regulations

King County is performing a periodic review of its Shoreline Master Program (SMP), as required by the Washington State Shoreline Management Act. The review ensures the SMP is consistent with changes in state law. This document summarizes the changes the County is proposing to make to align with state regulations. These changes have limited impact because they are already in effect due to changes made at the state level. Amending the County's SMP to reflect these state regulations ensures that the policies and rules for shorelines are clear to all who use and apply them.

Summary of Proposed 2019 Changes

The proposed SMP changes needed to be consistent with updates in state law include:

- Adding or correcting references to state regulations in the Washington Administrative Code (WAC) and the Revised Code of Washington (RCW).
- Adding a 90-day timeline for the review of projects submitted by the Washington State Department of Transportation.
- Adoption of state changes to the rules on geoduck aquaculture.
- Add a new procedure that addresses hardships created when a restoration project changes the ordinary high water mark.

Who Could be Affected?

These changes generally apply to all properties within shoreline jurisdiction.

Public Input Needed

These changes are required for state compliance. Are there other changes that should be made to the SMP?





2020 Comprehensive Plan Update

Please note, additional changes to shoreline regulations may be considered as part of the 2020 King County Comprehensive Plan update, including:

- Technical updates to the Shoreline Master Program jurisdiction list and map;
- Minor updates to classifications of shoreline properties;
- Technical updates to the text and policies of the Shoreline Master Program in Chapter 6 of the Comprehensive Plan;
- Updates to critical areas regulations, such as revising wetland buffer regulations to reflect the 2014 Washington State Wetland Rating System for Western Washington; and
- Regulatory changes to address risks and impacts of sea level rise to homes, businesses, and infrastructure in coastal areas (see Sea Level Rise one-pager).





King County is performing a periodic review of its Shoreline Master Program (SMP), as required by the Washington State Shoreline Management Act. The review ensures the SMP is consistent with changes in state law. In 2018 the state legislature approved restrictions on new and expanded non-native fish aquaculture (generally net pens) and directed the phase out current operations by 2025.

This document summarizes a proposed change that would prohibit the use of certain net pens to protect sensitive shoreline environments, water quality, habitat, and to prevent impacts on wild fish survival

Summary of Proposed 2019 Changes

- The SMP is proposed to be updated to reflect the change in state law by prohibiting net pens for non-native marine fish throughout its areas of shoreline jurisdiction.
- The SMP is proposed to be updated to expand the current prohibition of all fish net pens (for both native and non-native fish) from Inner Quartermaster Harbor to all of Quartermaster Harbor.

Who Could be Affected?

The prohibition of all non-native marine fish aquaculture would apply to all of King County's shoreline jurisdiction in Puget Sound. The prohibition of all fish net pens would apply to Quartermaster Harbor between Vashon and Maury Islands. These proposed changes would not affect Tribal operation of non-commercial pens for temporary rearing of young Puget Sound Salmon outside of Quartermaster Harbor.

CONTINUED ON BACK⇔

Net Pen Regulations





What are Net Pens?

Net pens are a type of large cage used to farm fish in open water. They are open systems that allow for the exchange of water between the farm and the surrounding environment.

Net pens can put local habitat and wild fish populations at risk:

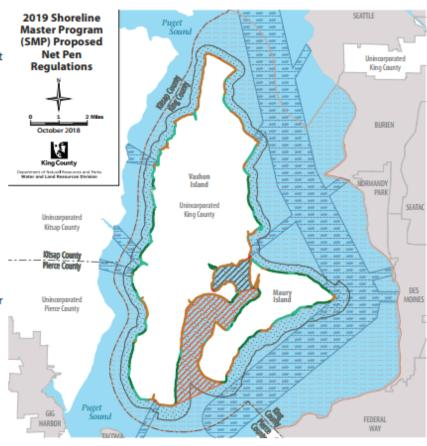
- Disease, and parasites associated with the fish farming operation are released in close proximity to native fish.
- Operations attract predators and mammals that get tangled in the nets and die.
- Extra nutrients from concentrated wastes and food can reduce dissolved oxygen levels in low flushing environments like Quartermaster Harbor.
- Farmed fish may escape and compete with native species for food and habitat and possibly colonize areas with native fish.



Public Input Needed

King County is proposing changes to its SMP to reduce risks to native salmon populations, protect sensitive shorelines and water quality, and ensure consistency with recent change in state regulations for non-native marine fish aquaculture. This would prohibit all nonnative fish aquaculture in King County's shoreline jurisdiction. Should the County go further and expand the current prohibition on all fish net pens in Inner Quartermaster Harbor to cover all of Ouartermaster Harbor, as proposed? Are there additional or alternative changes to the county's aquaculture standards that should be considered?

Map of Quartermaster Harbor



SMP Environmental Designations

- Aquatic
- Natural Natural
- Forestry
 Resource
- Conservancy
- Nural Rural
- Residential
 High Intensity

Existing Prohibitions

- Commercial Salmon Net Pens
 Along Shorelines with a
 SMP Natural Designation
- Within 1500 feet of Ordinary
 High Water Mark and Within the
 Maury Island Aquatic Reserve
- Fish Net Pens
 Within Inner Quartermaster
 Harbor

Proposed Prohibitions

- Fish Net Pens
 Within Outer
 Ouartermaster Harbor
- Non-Native Marine Finfish Aquaculture
- Within Areas of Puget Sound Under King County Jurisdiction

Existing uses that likely conflict with net pens

- Navigation Lanes and Undersea Cable/ Pipeline Crossings
- CITY Incorporated Area
- County Unincorporated Area
- --- County Boundary

The use of the information in this map is subject to the terms and conditions found at: www.kingcounty.gow/ senvices/gis/Maps/terms-of-use.aspx. Your access and use is conditioned on your acceptance of these terms and conditions. Data: King County GIS File: 181016_9315w_vashon_net_pen_regs.ai



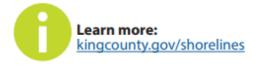
King County is performing a periodic review of its Shoreline Master Program (SMP), as required by the Washington State Shoreline Management Act. While there are no state requirements for consideration of sea level rise in shoreline master program updates, the County recognizes the growing risks of sea level rise to homes, businesses, and infrastructure in coastal areas and is preparing for these impacts.

The County is currently scoping 2020 amendments to the King County Comprehensive Plan, which guides development in unincorporated King County, including development in and adjacent to areas at risk to flooding and erosion damage. Concurrent with the public review process for the SMP, King County would also like to share most current information on projected sea level rise, and engage county residents about how to address sea level rise risks and hazards as part of the upcoming 2020 Comprehensive Plan update.

Summary of Proposed 2019 Changes

No sea level rise regulation changes are being proposed as part of the 2019 SMP update. However, the County wants to engage with residents about potential upcoming changes being considered as part of the 2020 Comprehensive Plan update.

CONTINUED ON BACK⇔




Sea Level Rise Regulations

Sea Level Rise

Over the next 50 years, sea levels are expected to rise by two to three feet, and by three to five feet by 2100. Without intervention, this is likely to cause a number of impacts to shoreline properties on Vashon-Maury Island such as:

- · Increased coastal erosion
- Salt water intrusion into fresh water wells and aquifers
- Increased flooding and failure of on-site septic systems
- · Loss of intertidal habitat

For more information on projected climate impacts in King County, please see the climate change infographic and the King County Strategic Climate Action Plan, Section 2.





Summary of Potential 2020 Changes

- New policy direction for ongoing engagement of coastal shoreline property owners about risks of sea level rise and best practices for addressing its impacts.
- New policy direction requiring periodic review of the best available science on sea level rise prior to
 future SMP updates. Update maps and regulations based on the best available science at the time, where
 appropriate.
- Potential code changes to address increasing risk of erosion and landslide hazards from projected with sea level rise along marine bluffs. This could include increased setback distances for new structures on top of marine bluffs.
- Potential code changes to address increasing risks of saltwater intrusion into groundwater and inundation
 of on-site septic systems in coastal flood hazard areas. This could include additional limits or conditions on
 groundwater wells and on-site septic systems in coastal flood hazard areas.
- Potential code changes to create a new buffer zone adjacent to and inland of the coastal flood hazard area to reflect increased flooding risks associated with sea level rise.

Who Could be Affected?

Shoreline property owners on Vashon-Maury Island would be affected by future, potential regulatory changes for setbacks from marine bluffs, and on-site septic systems and wells in coastal flood hazard areas. Vashon-Maury Island and portions of the intertidal zone along the Duwamish River in unincorporated King County could be impacted by additional buffers in coastal flood hazard areas.

Public Input Needed

The County wants to work with the public as we refine information on risks of sea level rise to homes, business, critical infrastructure, groundwater, and water quality, and to develop proposed actions (including education and potential changes to development regulations) to address these risks. What are your thoughts about how sea level rise may affect your property and/or your community? What kinds of issues should the County consider in its decision-making about how to best prepare for sea level rise? What are your thoughts about the potential regulatory changes? Are there other strategies or best practices that you would like the County to consider?



Map showing the 171 locations along Washington's coastline for which relative sea level projections are provided. Projections for each location can be downloaded from the project website:

www.wacoastalnetwork.com/wcrp-documents.html.

Source: WA Coastal Network, Protjected Sea Level Rise for Washington State, 2018



For more information on the 2020 Comprehensive Plan update, visit: kingcounty.gov/compplan