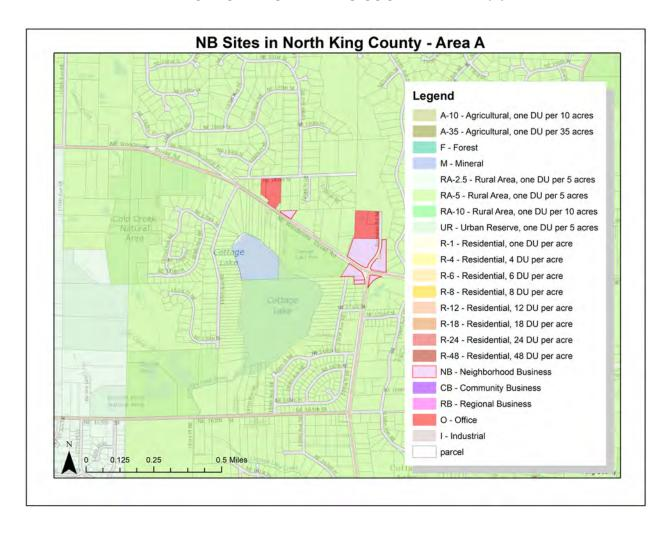
# Appendix A – Neighborhood Business-Zoned Sites in King County



# ${\sf NB\,SITES\,IN\,NORTH\,KING\,COUNTY-AREA\,A}$



Address:	17520 Avondale Road N.E.
Close to:	Woodinville/Cottage Lake
Parcel Number:	07-26-06-9001
Within Youth-oriented buffer?	Yes
Land Area:	93,767 square feet/2.15 acres
Building?	Yes
Current Use:	Retail Store
Theoretically Available?	No
Practicably Available?	No
Notes: Within 1 000 of Cottage Lake Dark	Le Dark



Address:	19145 N.E. Woodinville-Duvall Road
Close to:	Woodinville/Cottage Lake
Parcel Number:	07-26-06-9019
Within Youth-oriented buffer?	Yes
Land Area:	57,934 square feet/1.33 acres
Building?	Yes
Current Use:	Retail Store
Theoretically Available?	No
Practicably Available?	No
Notes: Within 1,000 of Cottage Lake Park	

# NB SITES IN NORTH KING COUNTY—AREA $\boldsymbol{\mathsf{A}}$



Address:	19118 N.E. Woodinville-Duvall Road
Close to:	Woodinville/Cottage Lake
Parcel Number:	07-26-06-9051
Within Youth-oriented buffer?	Yes
Land Area:	231,359 square feet/5.31 acres
Building?	Yes
Current Use:	Retail (Line/Strip)
Theoretically Available?	No
Practicably Available?	No
Notes: Within 1,000 of Cottage Lake Park	

# NB SITES IN NORTH KING COUNTY—AREA $\boldsymbol{\mathsf{A}}$



Address:	18800 N.E. Woodinville-Duvall Road
Close to:	Woodinville/Cottage Lake
Parcel Number:	07-26-06-9058
Within Youth-oriented buffer?	Yes
Land Area:	33,106 square feet/0.76 acres
Building?	Yes
Current Use:	Auto Service/Repair
Theoretically Available?	No
Practicably Available?	No
Notes: Within 1,000 feet of Cottage Lake Park	



Address:	17351 Avondale Road N.E.
Close to:	Woodinville/Cottage Lake
Parcel Number:	16-28-70-0126
Within Youth-oriented buffer?	Yes
Land Area:	15,920 square feet/0.37 acres
Building?	??
Current Use:	Single-family
Theoretically Available?	No
Practicably Available?	No
Notes: Within 1,000 feet of Cottage Lake Park	

# NB SITES IN NORTH KING COUNTY—AREA $\boldsymbol{\mathsf{A}}$

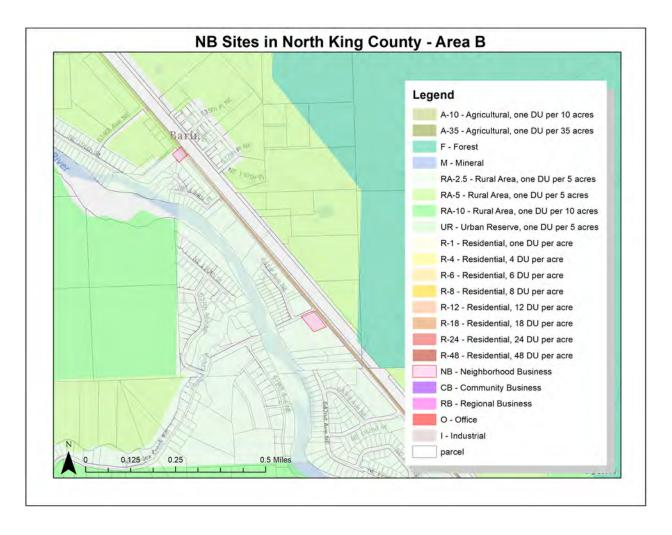


Address:	17345 Avondale Road N.E.
Close to:	Woodinville/Cottage Lake
Parcel Number:	16-28-70-0127
Within Youth-oriented buffer?	Yes
Land Area:	16,768 square feet/0.38 acres
Building?	Yes
Current Use:	Single-family
Theoretically Available?	No
Practicably Available?	No
Notes: Within 1,000 of Cottage Lake Park	

# NB SITES IN NORTH KING COUNTY—AREA $\boldsymbol{\mathsf{A}}$



Address:	17350 Avondale Road N.E.
Close to:	Woodinville/Cottage Lake
Parcel Number:	16-28-70-0200
Within Youth-oriented buffer?	Yes
Land Area:	20,993/0.48 acres
Building?	Yes
Current Use:	Office Building
Theoretically Available?	No
Practicably Available?	No
Notes: Within 1,000 feet of Cottage Lake Park	



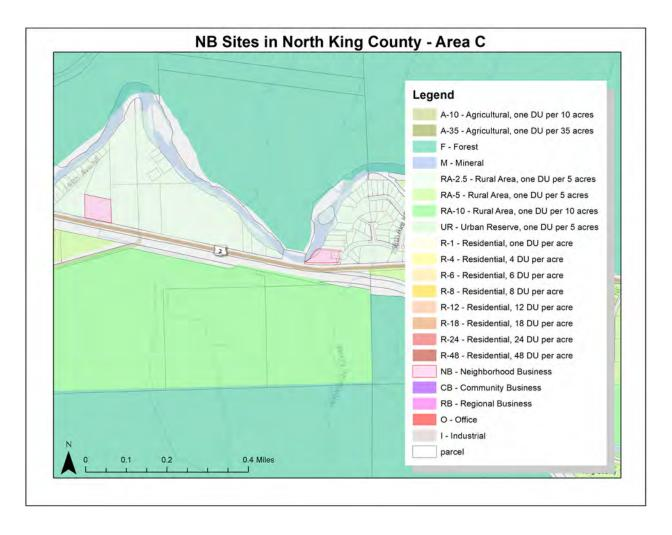
# NB SITES IN NORTH KING COUNTY—AREA $\boldsymbol{B}$



Address:	64201 N.E. Stevens Pass Highway
Close to:	Baring
Parcel Number:	02-26-10-9048
Within Youth-oriented buffer?	No
Land Area:	382,021 square feet/8.77 acres
Building?	Yes
Current Use:	Retail Store
Theoretically Available?	Yes
Practicably Available?	No
Notes: 3,420 sf, 1920	



Address:	19600-635 <sup>th</sup> Avenue N.E.
Close to:	Baring
Parcel Number:	02-26-10-9074
Within Youth-oriented buffer?	No
Land Area:	192,970 square feet/4.43 acres
Building?	Yes
Current Use:	Apartment/Mixed Use
Theoretically Available?	Yes
Practicably Available?	No
Notes: 2,744 square feet, 1911	





Address:	74510 N.E. Stevens Pass Highway
Close to:	Skykomish
Parcel Number:	25-26-11-9029
Within Youth-oriented buffer?	No
Land Area:	104,979 square feet/2.41 acres
Building?	Yes
Current Use:	Shell Structure
Theoretically Available?	Yes
Practicably Available?	Yes
Notes: 1,148 sf, 1957	



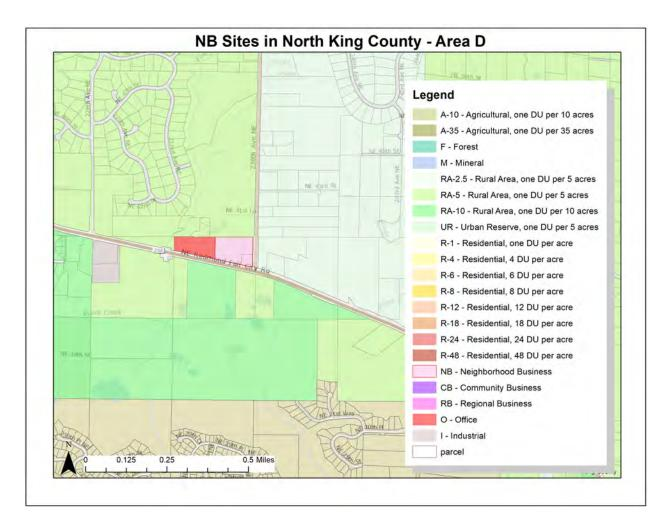
Address:	75400 N.E. Stevens Pass Highway
Close to:	Skykomish
Parcel Number:	25-26-11-9058
Within Youth-oriented buffer?	No
Land Area:	52,391 square feet/1.2 acres
Building?	Yes
Current Use:	Retail Store
Theoretically Available?	Yes
Practicably Available?	Yes
Notes: 3,480 sf, 1949	



Address:	75414 N.E. Stevens Pass Highway
Close to:	Skykomish
Parcel Number:	25-26-11-9059
Within Youth-oriented buffer?	No
Land Area:	12,196 square feet/0.28 acres
Building?	Yes
Current Use:	Single-family
Theoretically Available?	Yes
Practicably Available?	No
Notes: 2,450 sf, 1945	

#### No picture—undeveloped site

Address:	N/A
Close to:	Skykomish
Parcel Number:	25-26-11-9064
Within Youth-oriented buffer?	No
Land Area:	3,487 square feet/0.08 acres
Building?	No
Current Use:	Vacant
Theoretically Available?	Yes
Practicably Available?	No
Notes:	



# NB SITES IN NORTH KING COUNTY—AREA $\boldsymbol{D}$

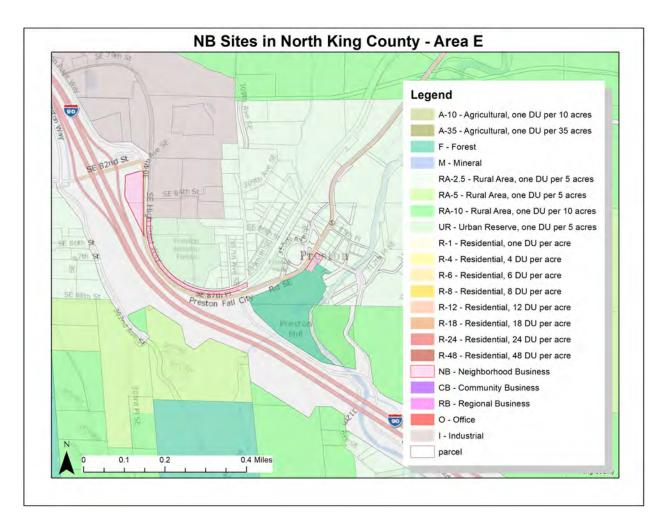


Address:	3925-236 <sup>th</sup> Avenue N.E.
Close to:	Sammamish/Redmond-Fall City Road
Parcel Number:	22-25-06-9029
Within Youth-oriented buffer?	No
Land Area:	225,833 square feet/5.18 acres
Building?	Yes
Current Use:	Shopping Center
Theoretically Available?	Yes
Practicably Available?	No
Notes: 46,733 sf, 1994	

# NB SITES IN NORTH KING COUNTY—AREA $\boldsymbol{D}$



Address:	23528 N.E. Redmond-Fall City Road
Close to:	Sammamish/Redmond-Fall City Road
Parcel Number:	22-25-06-9094
Within Youth-oriented buffer?	No
Land Area:	35,450 square feet/0.81 acres
Building?	Yes
Current Use:	Convenience Store with Gas
Theoretically Available?	Yes
Practicably Available?	No
Notes: 2,142 sf, 1997	





Address:	30385 S.E. High Point Way
Close to:	Preston
Parcel Number:	32-24-07-9006
Within Youth-oriented buffer?	Yes
Land Area:	31,185 square feet/0.72 acres
Building?	Yes
Current Use:	Office Building
Theoretically Available?	No
Practicably Available?	No
Notes: Within 1,000 feet of Preston Athletic Fields	

#### [...No picture—undeveloped site...]

Address:	30200 S.E. High Point Way
Close to:	Preston
Parcel Number:	32-24-07-9023
Within Youth-oriented buffer?	Yes
Land Area:	128,066 square feet/2.93 acres
Building?	No
Current Use:	?? Right-of-way/Utility, road
Theoretically Available?	No
Practicably Available?	No
Notes: Within 1,000 of Preston Athletic Fields	



Address:	30365 S.E. High Point Way
Close to:	Preston
Parcel Number:	32-24-07-9038
Within Youth-oriented buffer?	Yes
Land Area:	73,616 square feet/1.69 acres
Building?	Yes
Current Use:	Shopping Center (Neighborhood)
Theoretically Available?	No
Practicably Available?	No
Notes: Within 1,000 feet of Preston Athletic Fields	

#### [...No picture—undeveloped site...]

Address:	85XX Preston-Fall City Road S.E.
Close to:	Preston
Parcel Number:	68-93-30-0370
Within Youth-oriented buffer?	
Land Area:	1,920 square feet/0.04 acres
Building?	No
Current Use:	Vacant
Theoretically Available?	
Practicably Available?	
Notes: What is "Preston Park?"	



Address:	8606 Preston-Fall City Road S.E.
Close to:	Preston
Parcel Number:	68-93-30-0375
Within Youth-oriented buffer?	No
Land Area:	4,980 square feet/0.11 acres
Building?	Yes
Current Use:	Retail Store
Theoretically Available?	Yes
Practicably Available?	Yes
Notes: 1,948 sf, 1940	



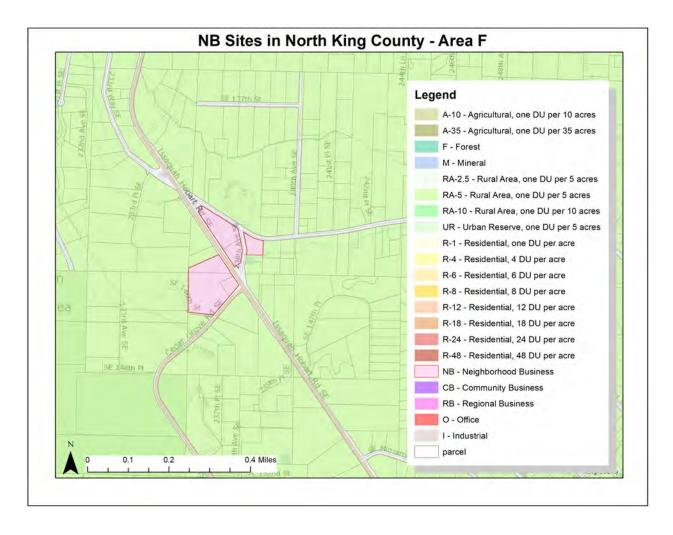
Address:	8606 Preston-Fall City Road S.E.
Close to:	Preston
Parcel Number:	68-93-30-0380
Within Youth-oriented buffer?	No
Land Area:	3,280 square feet/0.08 acres
Building?	No
Current Use:	Parking associated to retail store
Theoretically Available?	Yes
Practicably Available?	Yes
Notes:	

#### [...No picture—undeveloped site...]

Address:	86XX Preston-Fall City Road S.E.
Close to:	Preston
Parcel Number:	68-93-30-0385
Within Youth-oriented buffer?	No
Land Area:	1,780 square feet/0.04 acres
Building?	No
Current Use:	Vacant
Theoretically Available?	Yes
Practicably Available?	No
Notes:	



Address:	30818 Preston-Fall City Road S.E.
Close to:	Preston
Parcel Number:	68-93-30-0620
Within Youth-oriented buffer?	No
Land Area:	318,990
Building?	Tear-down
Current Use:	Vacant
Theoretically Available?	Yes
Practicably Available?	No
Notes: Owned by King County Parks.	





Address:	14222 Issaquah-Hobart Road S.E.
Close to:	Issaquah
Parcel Number:	15-23-06-9016
Within Youth-oriented buffer?	Yes
Land Area:	132,858 square feet/3.05 acres
Building?	Yes
Current Use:	Residential
Theoretically Available?	No
Practicably Available?	No
Notes: 2,600 sf, 1949	



Address:	23831 S.E. Tiger Mountain Road
Close to:	Issaquah
Parcel Number:	15-23-06-9039
Within Youth-oriented buffer?	Yes
Land Area:	79,714 square feet/1.83 acres
Building?	Yes
Current Use:	Residential and Warehouse
Theoretically Available?	No
Practicably Available?	No
Notes: 2,928 sf, 1965	

#### [...No picture—undeveloped site...]

Address:	143XX Issaquah-Hobart Road S.E.
Close to:	Issaquah
Parcel Number:	15-23-06-9056
Within Youth-oriented buffer?	Yes
Land Area:	52,707 square feet/1.21 acres
Building?	No
Current Use:	Vacant
Theoretically Available?	No
Practicably Available?	No
Notes:	



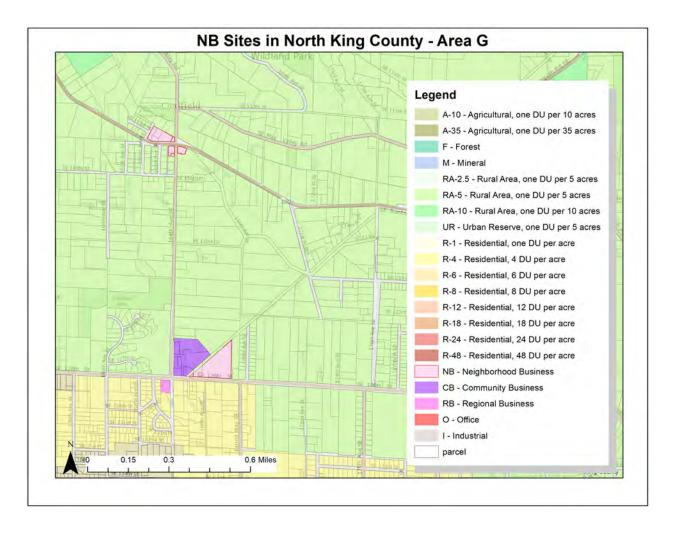
Address:	14331 Issaquah-Hobart Road S.E.
Close to:	Issaquah
Parcel Number:	15-23-06-9115
Within Youth-oriented buffer?	Yes
Land Area:	77,386 square feet/1.78 acres
Building?	Yes
Current Use:	Convenience Store with Gas
Theoretically Available?	No
Practicably Available?	No
Notes:	



Address:	243XX Tiger Mountain Road
Close to:	Issaquah
Parcel Number:	22-23-06-9095
Within Youth-oriented buffer?	Yes
Land Area:	273,556 square feet/6.28 acres
Building?	No
Current Use:	Vacant
Theoretically Available?	No
Practicably Available?	No
Notes:	



Address:	14401 Issaquah-Hobart Road S.E.
Close to:	Issaquah
Parcel Number:	22-23-06-9128
Within Youth-oriented buffer?	Yes
Land Area:	33,629 square feet/0.77 acres
Building?	Yes
Current Use:	Office
Theoretically Available?	No
Practicably Available?	No
Notes:	



# $\mbox{\sc nb}$ sites in north King County—area G



Address:	16610 S.E. 128 <sup>th</sup> Street
Close to:	Renton Highlands
Parcel Number:	12-23-05-9011
Within Youth-oriented buffer?	No
Land Area:	257,440 square feet/5.91 acres
Building?	Yes
Current Use:	Mini Warehouse
Theoretically Available?	Yes
Practicably Available?	No
Notes:	



Address:	165XX S.E. 128 <sup>th</sup> Street
Close to:	Renton Highlands
Parcel Number:	12-23-05-9061
Within Youth-oriented buffer?	No
Land Area:	6,750 square feet/0.15 acres
Building?	Uncertain
Current Use:	Uncertain
Theoretically Available?	Yes
Practicably Available?	No
Notes: Same owner of record as 12-23-05-9066	



Address:	16450 S.E. 128 <sup>th</sup> Street
Close to:	Renton Highlands
Parcel Number:	12-23-05-9066
Within Youth-oriented buffer?	No
Land Area:	28,992 square feet/0.67 acres
Building?	Uncertain
Current Use:	Uncertain
Theoretically Available?	Yes
Practicably Available?	No
Notes: Same owner of record as 12-23-05-9061	



Address:	16434 S.E. 128 <sup>th</sup> Street
Close to:	Renton Highlands
Parcel Number:	12-23-05-9069
Within Youth-oriented buffer?	No
Land Area:	10,348 square feet/0.24 acres
Building?	Yes
Current Use:	Office
Theoretically Available?	Yes
Practicably Available?	No
Notes: 1,176 sf, 1969	

# $\mbox{\sc nb}$ sites in north King County—area G



Address:	16326 S.E. Renton-Issaquah Road
Close to:	Renton Highlands
Parcel Number:	16-56-50-0005
Within Youth-oriented buffer?	No
Land Area:	4,134 square feet/0.09 acres
Building?	Yes
Current Use:	Retail Store
Theoretically Available?	Yes
Practicably Available?	No
Notes: 1,008 sf, 1981	

# $\mbox{\sc nb}$ sites in north King County—area G



Address:	16300 S.E. Renton-Issaquah Road
Close to:	Renton Highlands
Parcel Number:	16-56-50-0015
Within Youth-oriented buffer?	No
Land Area:	41,065 square feet/0.94 acres
Building?	Yes
Current Use:	Convenience Store with Gas
Theoretically Available?	Yes
Practicably Available?	No
Notes: 2,820 sf, 1985	



Address:	162XX S.E. Renton-Issaquah Road
Close to:	Renton Highlands
Parcel Number:	16-56-50-0025
Within Youth-oriented buffer?	No
Land Area:	20,400 square feet/0.47 acres
Building?	Uncertain
Current Use:	Uncertain/Parking Lot
Theoretically Available?	Yes
Practicably Available?	No
Notes: Same owner of record as 16-56-05-0070	



Address:	16224 S.E. Renton-Issaquah Road
Close to:	Renton Highlands
Parcel Number:	16-56-50-0045
Within Youth-oriented buffer?	
Land Area:	22,808 square feet/0.52 acres
Building?	Yes
Current Use:	Residential. Assessor: "Vacant"
Theoretically Available?	Yes
Practicably Available?	No
Notes:	



Address:	16238 S.E. Renton-Issaquah Road
Close to:	Renton Highlands
Parcel Number:	16-56-50-0070
Within Youth-oriented buffer?	No
Land Area:	11,096 square feet/0.25 acres
Building?	Yes
Current Use:	Assessor: Parking
Theoretically Available?	Yes
Practicably Available?	No
Notes: 4,320 square feet, 2010	



Address:	16341 S.E. Renton-Issaquah Road
Close to:	Renton Highlands
Parcel Number:	16-56-50-0510
Within Youth-oriented buffer?	No
Land Area:	14,400 square feet/0.33 acres
Building?	Yes
Current Use:	Restaurant
Theoretically Available?	Yes
Practicably Available?	No
Notes:	



Address:	11432-164 <sup>th</sup> Avenue S.E.
Close to:	Renton Highlands
Parcel Number:	16-56-50-0515
Within Youth-oriented buffer?	No
Land Area:	3,500 square feet/0.08 acres
Building?	Yes
Current Use:	Service Building
Theoretically Available?	Yes
Practicably Available?	Yes
Notes: 1,080 sf, 1952	

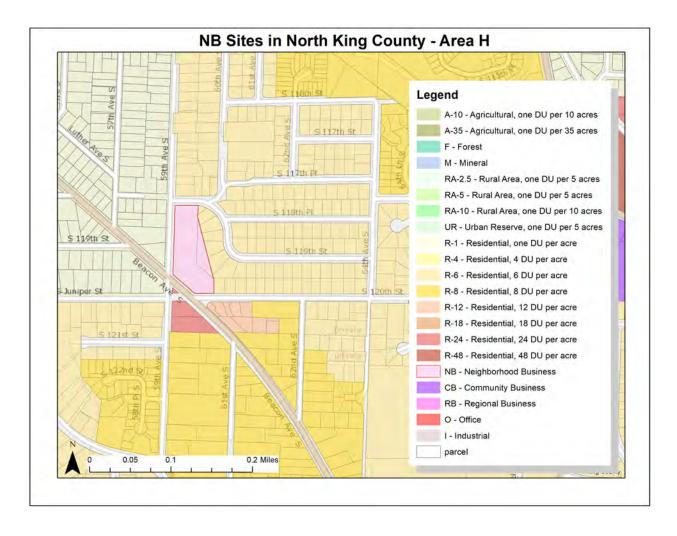
# $\mbox{\sc nb}$ sites in north King County—area G



Address:	114XX-164 <sup>th</sup> Avenue S.E.
Close to:	Renton Highlands
Parcel Number:	16-56-50-0515
Within Youth-oriented buffer?	No
Land Area:	6,100 square feet/.14 acres
Building?	Uncertain
Current Use:	Assessor: Vacant
Theoretically Available?	Yes
Practicably Available?	Yes
Notes:	



Address:	16409 S.E. Renton-Issaquah Road
Close to:	Renton Highlands
Parcel Number:	52-29-30-0250
Within Youth-oriented buffer?	No
Land Area:	21,700 square feet/.50 acres
Building?	Yes
Current Use:	Service Building
Theoretically Available?	Yes
Practicably Available?	Yes
Notes: 6,000 sf, 1940	

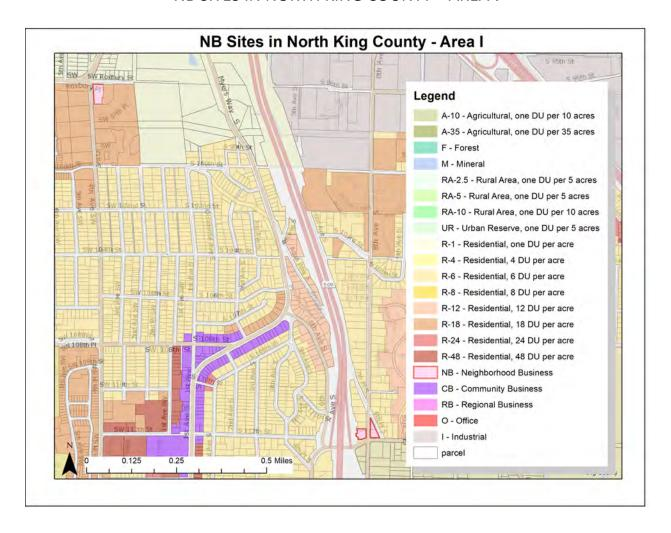




Address:	11900 Beacon Avenue South
Close to:	Skyway
Parcel Number:	11-23-04-9095
Within Youth-oriented buffer?	Yes
Land Area:	101,141 square feet/2.32 acres
Building?	No
Current Use:	Vacant
Theoretically Available?	No
Practicably Available?	No
Notes: Owned by Emanuel Ethiopian Orthodox	



Address:	N/A
Close to:	Skyway
Parcel Number:	03-99-00-0290
Within Youth-oriented buffer?	Yes
Land Area:	16,566 square feet/.38 acres
Building?	No
Current Use:	Vacant
Theoretically Available?	No
Practicably Available?	No
Notes: Owned by Emanuel Ethiopian Orthodox	





Address:	301 S.W. Roxbury Street
Close to:	North Highline
Parcel Number:	06-23-04-9296
Within Youth-oriented buffer?	Yes
Land Area:	82,615 square feet/1.90 acres
Building?	Yes
Current Use:	Residential
Theoretically Available?	No
Practicably Available?	No
Notes: Within 1,000 of Westcrest Park	



Address:	806 South 112 <sup>th</sup> Street
Close to:	North Highline
Parcel Number:	07-97-00-0181
Within Youth-oriented buffer?	No
Land Area:	13,081 square feet/0.30 acres
Building?	Yes
Current Use:	Service Building
Theoretically Available?	Yes
Practicably Available?	Yes
Notes: 1,540 sf, 1956	

Address:	8XX South 112 <sup>th</sup> Street
Close to:	North Highline
Parcel Number:	07-97-00-0182
Within Youth-oriented buffer?	No
Land Area:	6,650 square feet/0.15 acres
Building?	No
Current Use:	Vacant
Theoretically Available?	Yes
Practicably Available?	Yes
Notes:	



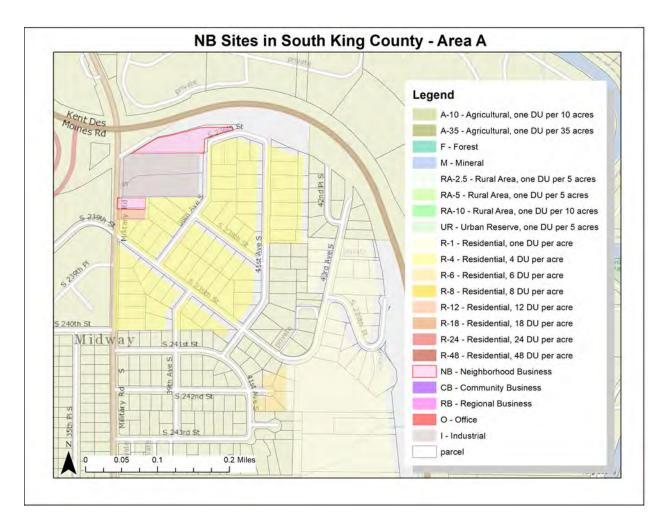
Address:	8XX South 112 <sup>th</sup> Street
Close to:	North Highline
Parcel Number:	07-97-00-0180
Within Youth-oriented buffer?	No
Land Area:	242 square feet/0.01 acres
Building?	No
Current Use:	Vacant
Theoretically Available?	Yes
Practicably Available?	No
Notes:	



Address:	11057-8 <sup>th</sup> Avenue South
Close to:	North Highline
Parcel Number:	07-97-00-0251
Within Youth-oriented buffer?	No
Land Area:	2,800 square feet/0.06 acres
Building?	Yes
Current Use:	Residence
Theoretically Available?	Yes
Practicably Available?	No
Notes:	



Address:	11057-8 <sup>th</sup> Avenue South
Close to:	North Highline
Parcel Number:	07-97-00-0252
Within Youth-oriented buffer?	No
Land Area:	15,684 square feet/0.36 acres
Building?	Yes
Current Use:	Convenience Store without Gas
Theoretically Available?	Yes
Practicably Available?	No
Notes:	

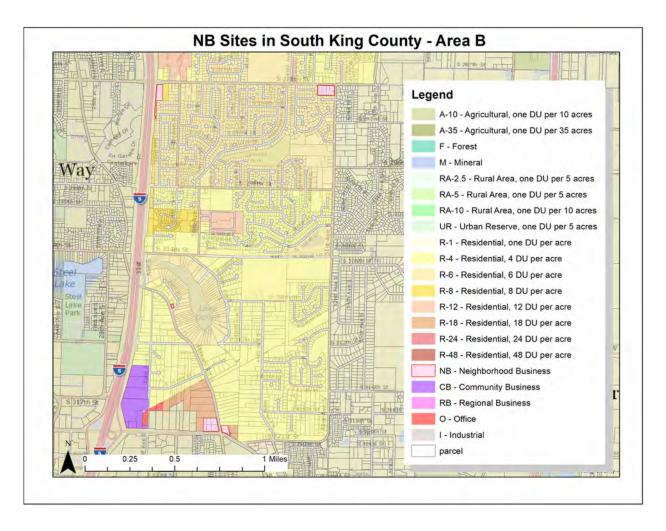




Address:	23600 Military Road South
Close to:	Des Moines
Assessor's Number:	15-22-04-9035
Within Youth-oriented Setback?	No
Land Area:	74,500 square feet/1.71 acres
Building?	Yes
Current Use:	Mini Warehouse
Theoretically Available?	Yes
Practicably Available?	No
Notes: Considerable amount of development on site	



Address:	23700 Military Road South
Close to:	Des Moines
Assessor's Number:	80-75-40-0550
Within Youth-oriented Setback?	No
Land Area:	16,547 square feet/0.38 acres
Building?	Yes
Current Use:	Mixed Use (Convenience Store, Duplex)
Theoretically Available?	Yes
Practicably Available?	No
Notes: 3,584 sf, 2006	





Address:	5011 South 288 <sup>th</sup> Street
Close to:	Federal Way
Assessor's Number:	03-21-04-9001
Within Youth-oriented Setback?	No
Land Area:	23,866 square feet/0.55 acres
Building?	Yes
Current Use:	Convenience Store with Gas
Theoretically Available?	Yes
Practicably Available?	No
Notes: 3,000 sf 1988	



Address:	<u>+</u> South 288 <sup>th</sup> Street & Interstate 5
Close to:	Federal Way
Assessor's Number:	03-21-04-9066
Within Youth-oriented Setback?	No
Land Area:	93,654 square feet/2.15 acres
Building?	No
Current Use:	Vacant
Theoretically Available?	Yes
Practicably Available?	No
Notes: FW-P29 limits the use to a	self-storage facility.

Address:	<u>+</u> South 288 <sup>th</sup> Street & 51 <sup>st</sup> Avenue South
Close to:	Federal Way
Assessor's Number:	03-21-04-9200
Within Youth-oriented Setback?	No
Land Area:	47,045 square feet/1.08 acres
Building?	No
Current Use:	Vacant
Theoretically Available?	Yes
Practicably Available?	Yes
Notes: Borders city of Auburn	

Address:	+ South 288th Street & 51st Avenue South
Close to:	Federal Way
Assessor's Number:	03-21-04-9201
Within Youth-oriented Setback?	Yes
Land Area:	38,768 square feet/0.89 acres
Building?	No
Current Use:	Vacant
Theoretically Available?	No
Practicably Available?	No
Notes: Within 1,000 feet of public s	school

Address:	<u>+</u> South 288 <sup>th</sup> Street & 51 <sup>st</sup> Avenue South
Close to:	Federal Way
Assessor's Number:	03-21-04-9202
Within Youth-oriented Setback?	Yes
Land Area:	38,768 square feet/0.89 acres
Building?	No
Current Use:	Vacant
Theoretically Available?	No
Practicably Available?	No
Notes: Within 1,000 feet of public	school

Address:	<u>+</u> South 288 <sup>th</sup> Street & Interstate 5
Close to:	Federal Way
Assessor's Number:	04-21-04-9045
Within Youth-oriented Setback?	No
Land Area:	25,700 square feet/0.59 acres
Building?	No
Current Use:	Vacant
Theoretically Available?	Yes
Practicably Available?	No
Notes: Impractical site dimensions	



Address:	31980 Military Road South
Close to:	Federal Way
Assessor's Number:	10-21-04-9065
Within Youth-oriented Setback?	No
Land Area:	55,321 square feet/1.27 acres
Building?	Yes
Current Use:	Convenience Store with Gas
Theoretically Available?	Yes
Practicably Available?	No
Notes:	



Address:	<u>+</u> South 320 <sup>th</sup> Street & Military Road South
Close to:	Federal Way
Assessor's Number:	15-21-04-9166
Within Youth-oriented Setback?	No
Land Area:	5,227
Building?	No
Current Use:	Vacant
Theoretically Available?	Yes
Practicably Available?	No
Notes: Impractical site dimensions.	

# ${\sf NB\ SITES\ IN\ SOUTH\ KING\ COUNTY-AREA\ B}$



Address:	30682 Military Road South
Close to:	Federal Way
Assessor's Number:	40-13-20-0064
Within Youth-oriented Setback?	Yes
Land Area:	7,764 square feet/0.18 acres
Building?	Yes
Current Use:	Office
Theoretically Available?	No
Practicably Available?	No
Notes: 1,920 sf 1979	



Address:	3910 South 320th Street
Close to:	Federal Way
Assessor's Number:	55-15-60-0046
Within Youth-oriented Setback?	No
Land Area:	43,563 square feet/1.0 acres
Building?	Yes
Current Use:	Convenience Store with Gas
Theoretically Available?	Yes
Practicably Available?	No
Notes:	



Address:	3810 South 320 <sup>th</sup> Street
Close to:	Federal Way
Assessor's Number:	55-15-60-0047
Within Youth-oriented Setback?	
Land Area:	20,000 square feet/0.46 acres
Building?	Yes
Current Use:	Uncertain – see notes.
Theoretically Available?	Yes
Practicably Available?	Yes

Notes: Assessor says single family but property may be in commercial use. Shares an owner and parking with property to the east.

# NB SITES IN SOUTH KING COUNTY—REE B



	Notes:
oN	Practicably Available?
Yes	Theoretically Available?
Office	Current Use:
Yes	9 Sanibling
28,000 square feet/0.64 acres	Land Area:
οN	Within Youth-oriented Setback?
8+00-09-51-55	Assessor's Number:
Federal Way	Close to:
3820 South 320 <sup>th</sup> Street	Address:

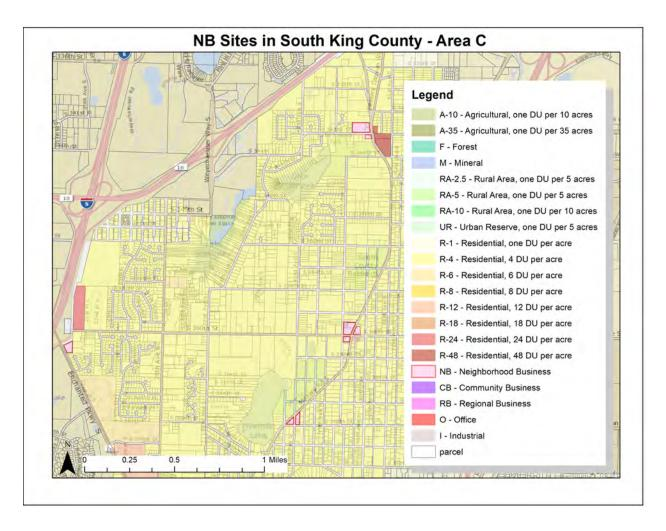


Address:	31827 Military Road South
Close to:	Federal Way
Assessor's Number:	55-15-60-0050
Within Youth-oriented Setback?	Yes
Land Area:	38,816 square feet/0.89 acres
Building?	Yes
Current Use:	Single-Family
Theoretically Available?	Yes
Practicably Available?	No
Notes: 1,786 sf, 1943	

Address:	31827 Military Road South
Close to:	Federal Way
Assessor's Number:	55-15-60-0051
Within Youth-oriented Setback?	No
Land Area:	20,000 square feet/0.46 acres
Building?	No
Current Use:	Vacant
Theoretically Available?	Yes
Practicably Available?	No
Notes:	

Address:	<u>+</u> South 320 <sup>th</sup> Street & Military Road South
Close to:	Federal Way
Assessor's Number:	55-15-60-0052
Within Youth-oriented Setback?	No
Land Area:	24,000 square feet/0.55 acres
Building?	No
Current Use:	Vacant
Theoretically Available?	Yes
Practicably Available?	No
Notes:	

#### NB SITES IN SOUTH KING COUNTY—AREA C



## NB SITES IN SOUTH KING COUNTY—AREA C



Address:	36644 Military Road South
Close to:	Five Mile Lake Park
Assessor's Number:	37-50-60-0789
Within Youth-oriented Setback?	Yes
Land Area:	20,157 square feet/0.46 acres
Building?	Yes
Current Use:	Retail
Theoretically Available?	No
Practicably Available?	No
Notes: Within 1,000 feet of Five Mile Lake Park	



Address:	<u>+</u> South 368 <sup>th</sup> Street & Military Road
Close to:	Five Mile Lake Park
Assessor's Number:	37-50-60-0790
Within Youth-oriented Setback?	Yes
Land Area:	9,600 square feet/0.22 acres
Building?	No
Current Use:	Vacant
Theoretically Available?	No
Practicably Available?	No
Notes: Within 1,000 feet of Five Mile Lake Park	

## NB SITES IN SOUTH KING COUNTY—AREA C



Address:	<u>+</u> South 368 <sup>th</sup> Street & Military Road South
Close to:	Five Mile Lake Park
Assessor's Number:	37-50-60-0807
Within Youth-oriented Setback?	Yes
Land Area:	9,163 square feet/0.21 acres
Building?	No
Current Use:	Vacant
Theoretically Available?	No
Practicably Available?	No
Notes: Within 1,000 feet of Five Mile Lake Park	



Address:	<u>+</u> South 368 <sup>th</sup> Street & Military Road South
Close to:	Five Mile Lake Park
Assessor's Number:	37-50-60-0840
Within Youth-oriented Setback?	Yes
Land Area:	19,478 square feet/0.45 acres
Building?	No
Current Use:	Vacant
Theoretically Available?	No
Practicably Available?	No
Notes: Within 1,000 feet of Five Mile Lake Park	



Address:	<u>+</u> South 368 <sup>th</sup> Street & Military Road South
Close to:	Five Mile Lake Park
Assessor's Number:	37-50-60-0841
Within Youth-oriented Setback?	Yes
Land Area:	5,357 square feet/0.12 acres
Building?	No
Current Use:	Vacant
Theoretically Available?	No
Practicably Available?	No
Notes: Within 1,000 feet of Five Mile Lake Park	



Address:	<u>+</u> South 360 <sup>th</sup> Street & Military Road South
Close to:	Five Mile Lake
Assessor's Number:	37-51-60-3963
Within Youth-oriented Setback?	No
Land Area:	27,805 square feet/0.64 acres
Building?	No
Current Use:	Vacant
Theoretically Available?	Yes
Practicably Available?	Yes
Notes:	

## NB SITES IN SOUTH KING COUNTY—AREA C



Address:	<u>+</u> South 360 <sup>th</sup> Street & Military Road South
Close to:	Five Mile Lake
Assessor's Number:	37-51-60-3971
Within Youth-oriented Setback?	No
Land Area:	5,600 square feet/0.13 acres
Building?	No
Current Use:	Vacant
Theoretically Available?	Yes
Practicably Available?	No
Notes:	



Address:	<u>+</u> South 360 <sup>th</sup> Street & Military Road South
Close to:	Five Mile Lake
Assessor's Number:	37-51-60-4003
Within Youth-oriented Setback?	No
Land Area:	9,240 square feet/0.21 acres
Building?	No
Current Use:	Vacant
Theoretically Available?	Yes
Practicably Available?	No
Notes:	

Address:	<u>+</u> South 360 <sup>th</sup> Street & Military Road South
Close to:	Five Mile Lake
Assessor's Number:	37-51-60-4017
Within Youth-oriented Setback?	Yes
Land Area:	9,600 square feet/0.22 acres
Building?	No
Current Use:	Vacant
Theoretically Available?	No
Practicably Available?	No
Notes: Within 1,000 feet of South County Ballfields	

Address:	<u>+</u> South 360 <sup>th</sup> Street & Military Road South
Close to:	Five Mile Lake
Assessor's Number:	37-51-60-4019
Within Youth-oriented Setback?	Yes
Land Area:	4,800 square feet/0.11 acres
Building?	No
Current Use:	Vacant
Theoretically Available?	No
Practicably Available?	No
Notes: Within 1,000 feet of South County Ballfields	

## NB SITES IN SOUTH KING COUNTY—AREA C

Address:	<u>+</u> South 360 <sup>th</sup> Street & Military Road South
Close to:	Five Mile Lake
Assessor's Number:	37-51-60-4023
Within Youth-oriented Setback?	No
Land Area:	4,800 square feet/0.11 acres
Building?	No
Current Use:	Vacant
Theoretically Available?	Yes
Practicably Available?	No
Notes:	



Address:	35849 Military Road South
Close to:	Five Mile Lake
Assessor's Number:	37-51-60-4040
Within Youth-oriented Setback?	Yes
Land Area:	50,444 square feet/1.16 acres
Building?	Yes
Current Use:	Single-family
Theoretically Available?	No
Practicably Available?	No
Notes: Within 1,000 feet of Five Mile Lake Park	



Address:	35829 Military Road South
Close to:	Five Mile Lake
Assessor's Number:	37-51-60-4046
Within Youth-oriented Setback?	Yes
Land Area:	30,126 square feet/0.69 acres
Building?	No
Current Use:	Vacant
Theoretically Available?	No
Practicably Available?	No
Notes: Within 1,000 feet of South County Ballfields	



Address:	+ South 360th Street & Military Road South
Close to:	Five Mile Lake Park
Assessor's Number:	37-51-60-4144
Within Youth-oriented Setback?	Yes
Land Area:	9,391 square feet/0.22 acres
Building?	No
Current Use:	Vacant
Theoretically Available?	No
Practicably Available?	No
Notes: Within 1,000 feet of Five Mile Lake Park	

## NB SITES IN SOUTH KING COUNTY—AREA C



Address:	+ South 360th Street & Military Road South
Close to:	Five Mile Lake Park
Assessor's Number:	37-51-60-4145
Within Youth-oriented Setback?	Yes
Land Area:	22,158 square feet/0.51 acre
Building?	No
Current Use:	Vacant
Theoretically Available?	No
Practicably Available?	No
Notes: Within 1,000 feet of Five Mile Lake Park	

#### NB SITES IN SOUTH KING COUNTY—AREA C

Address:	<u>+</u> Enchanted Pkwy S and S 360 <sup>th</sup> St
Close to:	Five Mile Lake Park
Assessor's Number:	28-21-04-9171
Within Youth-oriented Setback?	No
Land Area:	63,162 square feet/1.45 acre
Building?	No
Current Use:	Vacant
Theoretically Available?	Yes
Practicably Available?	Yes
Notes:	



Address:	34041 Military Road South
Close to:	Lake Geneva Park
Assessor's Number:	50-66-40-0381
Within Youth-oriented Setback?	Yes
Land Area:	11,078 square feet/0.25 acres
Building?	Yes
Current Use:	Convenience Store without Gas
Theoretically Available?	No
Practicably Available?	No
Notes: Within 1,000 feet of Lake Geneva Park	



Address:	34049 Military Road South
Close to:	Lake Geneva Park
Assessor's Number:	50-66-40-0382
Within Youth-oriented Setback?	Yes
Land Area:	17,182 square feet/0.39 acres
Building?	Yes
Current Use:	Uncertain—Assessor says Retail
Theoretically Available?	No
Practicably Available?	No
Notes: Within 1,000 feet of Lake Geneva Park	

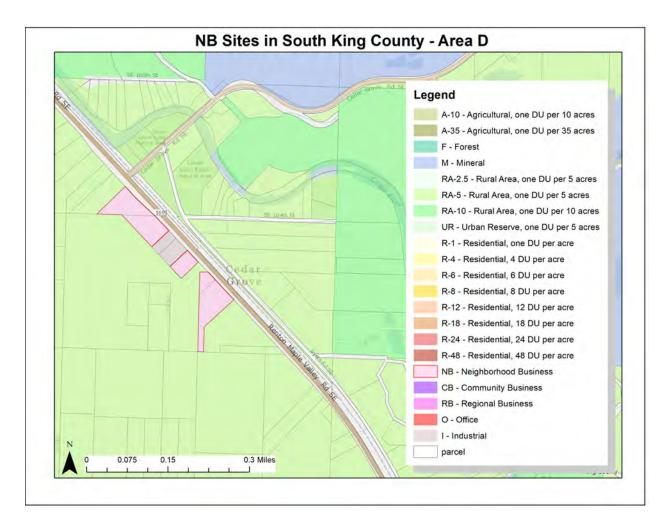


Address:	<u>+</u> South 342 <sup>nd</sup> Street & Military Road South
Close to:	Lake Geneva Park
Assessor's Number:	50-66-40-0386
Within Youth-oriented Setback?	Yes
Land Area:	117,612 square feet/2.7 acres
Building?	No
Current Use:	Vacant
Theoretically Available?	No
Practicably Available?	No
Notes: Within 1,000 feet of Lake Geneva Park	



Address:	4655 South 342 <sup>nd</sup> Street
Close to:	Lake Geneva Park
Assessor's Number:	50-66-40-0583
Within Youth-oriented Setback?	Yes
Land Area:	22,475 square feet/0.52 acres
Building?	Yes
Current Use:	Single Family
Theoretically Available?	No
Practicably Available?	No
Notes: Within 1,000 feet of Lake Geneva Park	

#### NB SITES IN SOUTH KING COUNTY—AREA D





Address:	18605 Renton-Maple Valley Road S.E.
Close to:	Cedar Grove
Assessor's Number:	32-23-06-9035
Within Youth-oriented Setback?	No
Land Area:	104,544 square feet/2.4 acres
Building?	Yes
Current Use:	Tavern
Theoretically Available?	Yes
Practicably Available?	Yes
Notes:	



Address:	186XX Renton-Maple Valley Road S.E.
Close to:	Cedar Grove
Assessor's Number:	32-23-06-9037
Within Youth-oriented Setback?	No
Land Area:	20,830 square feet/0.48 acres
Building?	No
Current Use:	Vacant/Associated Parking for -9035
Theoretically Available?	Yes
Practicably Available?	Yes
Notes:	



Address:	18407 Renton-Maple Valley Road S.E.
Close to:	Cedar Grove
Assessor's Number:	32-23-06-9052
Within Youth-oriented Setback?	No
Land Area:	82,764 square feet/1.9 acres
Building?	Yes
Current Use:	Recycling
Theoretically Available?	Yes
Practicably Available?	Yes
Notes:	

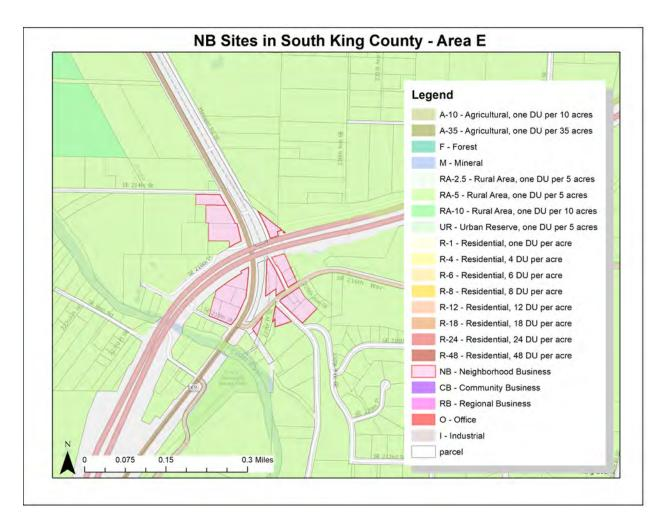


Address:	18407 Renton-Maple Valley Road S.E.
Close to:	Cedar Grove
Assessor's Number:	32-23-06-9070
Within Youth-oriented Setback?	No
Land Area:	71,438 square feet/1.64 acres
Building?	Yes
Current Use:	Recycling
Theoretically Available?	Yes
Practicably Available?	Yes
Notes:	



Address:	18455 Renton-Maple Valley Road S.E.
Close to:	Cedar Grove
Assessor's Number:	32-23-06-9152
Within Youth-oriented Setback?	No
Land Area:	36,800 square feet/0.84 acres
Building?	Yes
Current Use:	Service Building
Theoretically Available?	Yes
Practicably Available?	Yes
Notes:	

#### NB SITES IN SOUTH KING COUNTY—AREA E



## NB SITES IN SOUTH KING COUNTY—AREA E

Address:	215XX S.E. Norvydan Road
Close to:	Maple Valley
Assessor's Number:	09-22-06-9042
Within Youth-oriented Setback?	No
Land Area:	19,190 square feet/0.44 acres
Building?	No
Current Use:	Vacant
Theoretically Available?	Yes
Practicably Available?	No
Notes: Owner of record is State of Washington	

## NB SITES IN SOUTH KING COUNTY—AREA E



Address:	None
Close to:	Maple Valley
Assessor's Number:	10-22-06-9013
Within Youth-oriented Setback?	No
Land Area:	9,117 square feet/0.21 acres
Building?	Teardown
Current Use:	Vacant
Theoretically Available?	Yes
Practicably Available?	No
Notes: Within 1,000 feet of Fred V. Habenicht Rotary Park	



Address:	21715 Dorre Don Way S.E.
Close to:	Maple Valley
Assessor's Number:	10-22-06-9022
Within Youth-oriented Setback?	No
Land Area:	16,372 square feet/0.38 acres
Building?	Yes
Current Use:	Automotive Repair
Theoretically Available?	Yes
Practicably Available?	No
Notes: Within 1,000 feet of Fred V. Habenicht Rotary Park (Developing Local Park)	



Address:	22815 S.E. 216 <sup>th</sup> Way
Close to:	Maple Valley
Assessor's Number:	10-22-06-9036
Within Youth-oriented Setback?	No
Land Area:	10,050 square feet/0.23 acres
Building?	Yes
Current Use:	Office Building
Theoretically Available?	Yes
Practicably Available?	No
Notes: Within 1,000 feet of Fred V. Habenicht Rotary Park	



Address:	21620 Maxwell Road S.E.
Close to:	Maple Valley
Assessor's Number:	10-22-06-9047
Within Youth-oriented Setback?	No
Land Area:	10,000 square feet/0.23 acres
Building?	Yes
Current Use:	Public Utility
Theoretically Available?	Yes
Practicably Available?	No
Notes: Within 1,000 feet of Fred V. Habenicht Rotary Park	



Address:	22805 S.E. 216 <sup>th</sup> Way
Close to:	Maple Valley
Assessor's Number:	10-22-06-9052
Within Youth-oriented Setback?	No
Land Area:	14,831 square feet/0.34 acres
Building?	Yes
Current Use:	Retail Store
Theoretically Available?	Yes
Practicably Available?	No
Notes: Within 1,000 feet of Fred V. Habenicht Rotary Park	



Address:	21610 Dorre Don Way S.E.
Close to:	Maple Valley
Assessor's Number:	10-22-06-9055
Within Youth-oriented Setback?	No
Land Area:	30,582 square feet/0.70 acres
Building?	No
Current Use:	Vacant
Theoretically Available?	Yes
Practicably Available?	No
Notes: Within 1,000 feet of Fred V. Habenicht Rotary Park	



Address:	22807 S.E. 216 <sup>th</sup> Way
Close to:	Maple Valley
Assessor's Number:	10-22-06-9101
Within Youth-oriented Setback?	No
Land Area:	6,108 square feet/0.14 acres
Building?	Yes
Current Use:	Retail Store
Theoretically Available?	Yes
Practicably Available?	No
Notes: Within 1,000 feet of Fred V. Habenicht Rotary Park	

Address:	228XX S.E. 216 <sup>th</sup> Way
Close to:	Maple Valley
Assessor's Number:	10-22-06-9109
Within Youth-oriented Setback?	No
Land Area:	7,018 square feet/0.16 acres
Building?	No
Current Use:	Public Utility
Theoretically Available?	Yes
Practicably Available?	No
Notes: Within 1,000 feet of Fred V. Habenicht Rotary Park	





Address:	21415 Renton-Maple Valley Road S.E.
Close to:	Maple Valley
Assessor's Number:	27-52-20-0005
Within Youth-oriented Setback?	No
Land Area:	43,995 square feet/1.01 acres
Building?	No (Tent)
Current Use:	Produce Stand
Theoretically Available?	Yes
Practicably Available?	Yes
Notes: Produce stand is operated under a commercial tent	



Address:	21415 Renton-Maple Valley Road S.E.
Close to:	Maple Valley
Assessor's Number:	27-52-20-0006
Within Youth-oriented Setback?	No
Land Area:	42,875 square feet/0.98 acres
Building?	Yes
Current Use:	Food Bank
Theoretically Available?	Yes
Practicably Available?	No
Notes: Owner of record is Maple Valley Food Bank	



Address:	22620 S.E. 216 <sup>th</sup> Place
Close to:	Maple Valley
Assessor's Number:	27-52-20-0007
Within Youth-oriented Setback?	No
Land Area:	55,192 square feet/1.27 acres
Building?	Yes
Current Use:	Retail Store, Office, Service/Repair Garage
Theoretically Available?	Yes
Practicably Available?	Yes
Notes:	

Address:	216XX Maxwell Road S.E.
Close to:	Maple Valley
Assessor's Number:	51-05-40-0025
Within Youth-oriented Setback?	No
Land Area:	24,800 square feet/0.57 acres
Building?	No
Current Use:	Vacant
Theoretically Available?	Yes
Practicably Available?	No
Notes: Within 1,000 feet of Fred V. Habenicht Rotary Park; Owner is K.C. Parks	

Address:	216XX Maxwell Road S.E.
Close to:	Maple Valley
Assessor's Number:	51-05-40-0085
Within Youth-oriented Setback?	No
Land Area:	2,209 square feet/0.05 acres
Building?	No
Current Use:	Vacant
Theoretically Available?	Yes
Practicably Available?	No
Notes: Within 1,000 feet of Fred V. Habenicht Rotary Park	

Address:	22611 S.E. 216 <sup>th</sup> Way
Close to:	Maple Valley
Assessor's Number:	51-05-40-0105
Within Youth-oriented Setback?	No
Land Area:	6,658 square feet/0.15 acres
Building?	No
Current Use:	Associated Parking
Theoretically Available?	Yes
Practicably Available?	No
Notes: Within 1,000 feet of Fred V. Habenicht Rotary Park	



Address:	21629 Renton-Maple Valley Road S.E.
Close to:	Maple Valley
Assessor's Number:	51-08-40-0010
Within Youth-oriented Setback?	No
Land Area:	27,368 square feet/0.63 acres
Building?	Yes
Current Use:	Office Building
Theoretically Available?	Yes
Practicably Available?	No
Notes: Within 1,000 feet of Fred V. Habenicht Rotary Park	



Address:	21635 Renton-Maple Valley Road S.E.
Close to:	Maple Valley
Assessor's Number:	51-08-40-0011
Within Youth-oriented Setback?	No
Land Area:	24,612 square feet/0.57 acres
Building?	Yes
Current Use:	Service Building
Theoretically Available?	Yes
Practicably Available?	No
Notes: Within 1,000 feet of Fred V. Habenicht Rotary Park	



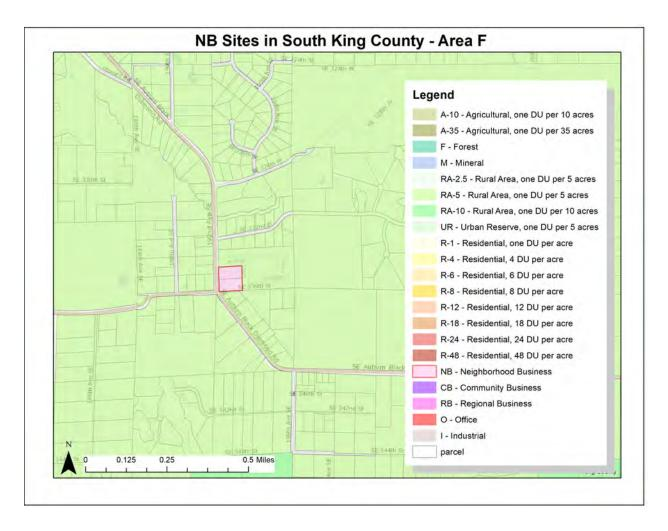
Address:	21655 Renton-Maple Valley Road S.E.
Close to:	Maple Valley
Assessor's Number:	51-08-40-0012
Within Youth-oriented Setback?	No
Land Area:	32,812 square feet/0.75 acres
Building?	Yes
Current Use:	Grocery Store
Theoretically Available?	Yes
Practicably Available?	No
Notes: Within 1,000 feet of Fred V. Habenicht Rotary Park	



Address:	22520 S.E. 218 <sup>th</sup> Street
Close to:	Maple Valley
Assessor's Number:	51-08-40-0013
Within Youth-oriented Setback?	No
Land Area:	15,725 square feet/0.36 acres
Building?	Yes
Current Use:	Medical/Dental Building
Theoretically Available?	Yes
Practicably Available?	No
Notes: Within 1,000 feet of Fred V. Habenicht Rotary Park	



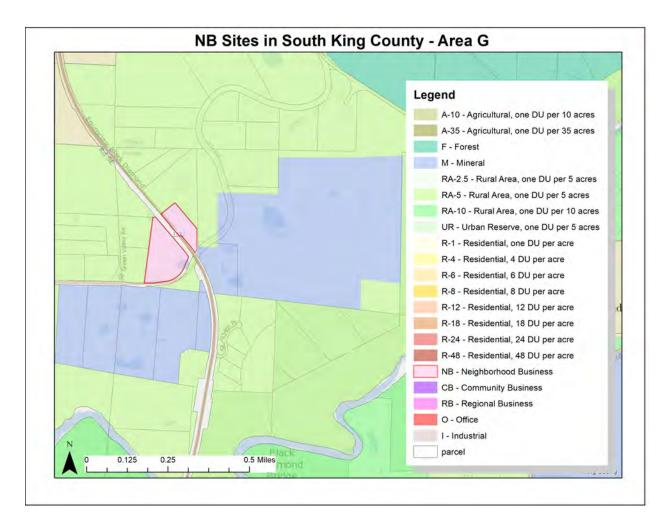
Address:	21641 Renton-Maple Valley Road S.E.
Close to:	Maple Valley
Assessor's Number:	51-08-40-0014
Within Youth-oriented Setback?	No
Land Area:	18,955 square feet/0.44 acres
Building?	Yes
Current Use:	Convenience Store with Gas
Theoretically Available?	Yes
Practicably Available?	No
Notes: Within 1,000 feet of Fred V. Habenicht Rotary Park	



Address:	334XX-192 <sup>nd</sup> Avenue S.E.
Close to:	Auburn/Black Diamond
Assessor's Number:	18-21-06-9058
Within Youth-oriented Setback?	No
Land Area:	76,026 square feet/1.74 acres
Building?	No
Current Use:	Vacant/Utility
Theoretically Available?	Yes
Practicably Available?	No
Notes: Owned by Puget Sound Energy	



Address:	33428-192 <sup>nd</sup> Avenue S.E.
Close to:	Lake Sawyer
Assessor's Number:	18-21-06-9059
Within Youth-oriented Setback?	No
Land Area:	76,026 square feet/1.74 acres
Building?	Yes
Current Use:	Restaurant
Theoretically Available?	Yes
Practicably Available?	No
Notes:	

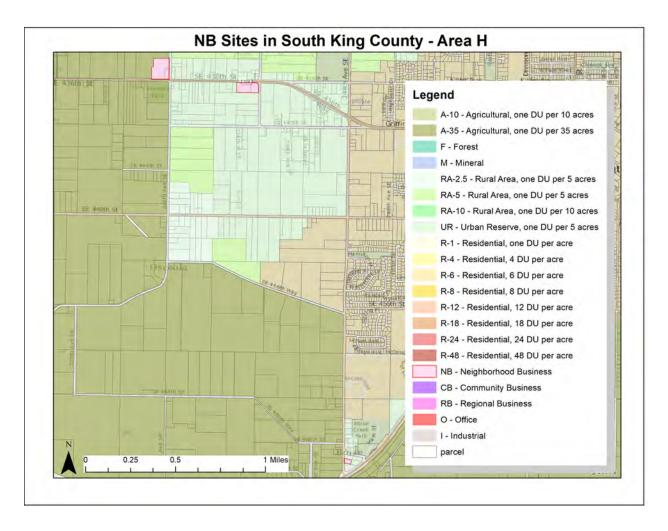




Address:	26130 S.E. Green Valley Road
Close to:	Black Diamond
Assessor's Number:	24-21-06-9011
Within Youth-oriented Setback?	No
Land Area:	506,167 square feet/11.62 acres
Building?	Yes
Current Use:	Single-family
Theoretically Available?	Yes
Practicably Available?	No
Notes:	



Address:	34816 Enumclaw-Black Diamond Road S.E.
Close to:	Black Diamond
Assessor's Number:	24-21-06-9031
Within Youth-oriented Setback?	No
Land Area:	222,156 square feet/5.1 acres
Building?	Yes
Current Use:	Office
Theoretically Available?	Yes
Practicably Available?	No
Notes:	





Address:	43529-228 <sup>th</sup> Avenue S.E.
Close to:	Enumclaw
Assessor's Number:	21-20-06-9028
Within Youth-oriented Setback?	Yes
Land Area:	36,856 square feet/0.85 acres
Building?	Yes
Current Use:	Convenience Store with Gas
Theoretically Available?	No
Practicably Available?	No
Notes: Within 1,000 feet of Farmers Park	



Address:	22712 S.E. 436 <sup>th</sup> Street
Close to:	Enumclaw
Assessor's Number:	21-20-06-9039
Within Youth-oriented Setback?	Yes
Land Area:	271,379 square feet/6.2 acres
Building?	Yes
Current Use:	Uncertain: Assessor says farm
Theoretically Available?	No
Practicably Available?	No
Notes: Within 1,000 feet of Farmers Park	



Address:	43501-228 <sup>th</sup> Avenue S.E.
Close to:	Enumclaw
Assessor's Number:	21-20-06-9045
Within Youth-oriented Setback?	Yes
Land Area:	7,100 square feet/0.16 acres
Building?	Yes
Current Use:	Single-family
Theoretically Available?	No
Practicably Available?	No
Notes: Within 1,000 feet of Farmers Park	



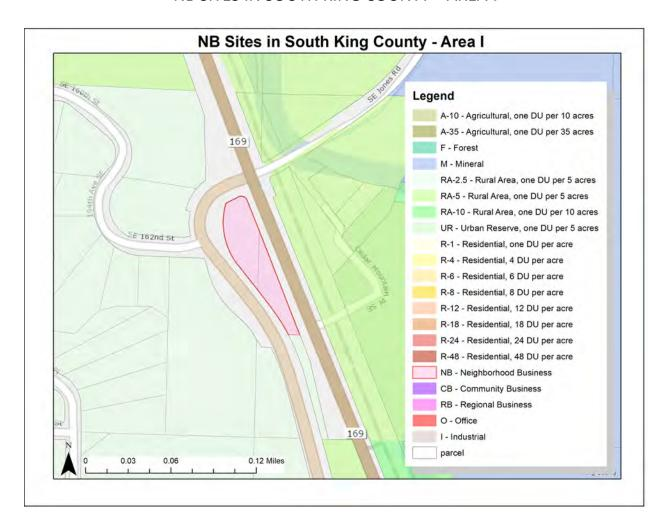
Address:	23525 S.E. 436th Street
Close to:	Enumclaw
Assessor's Number:	22-20-06-9011
Within Youth-oriented Setback?	No
Land Area:	61,855 square feet/1.42 acres
Building?	Yes
Current Use:	Tavern
Theoretically Available?	Yes
Practicably Available?	No
Notes:	



Address:	23407 S.E. 436 <sup>th</sup> Street
Close to:	Enumclaw
Assessor's Number:	22-20-06-9031
Within Youth-oriented Setback?	No
Land Area:	120,226
Building?	Yes
Current Use:	Retail
Theoretically Available?	Yes
Practicably Available?	No
Notes:	

#### ADD SOUTH PARCEL

Address:	23407 S.E. 436 <sup>th</sup> Street
Close to:	Enumclaw
Assessor's Number:	22-20-06-9031
Within Youth-oriented Setback?	No
Land Area:	120,226
Building?	Yes
Current Use:	Retail
Theoretically Available?	Yes
Practicably Available?	No
Notes:	

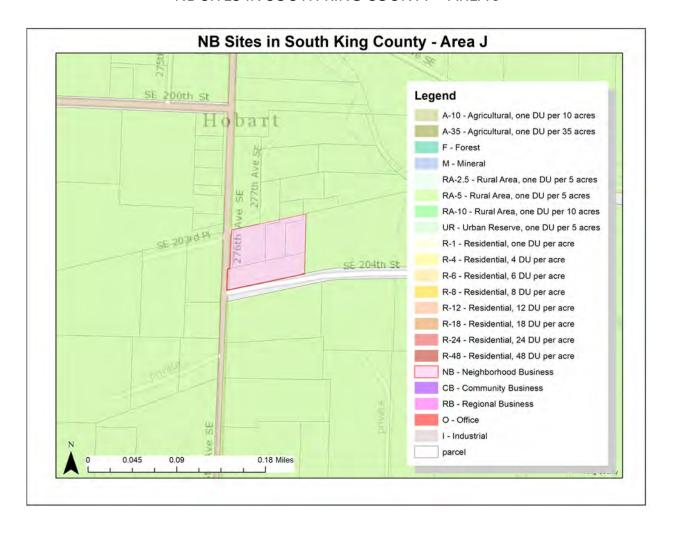




Address:	161XX Renton-Maple Valley Road S.E.
Close to:	Cedar River
Assessor's Number:	29-23-06-9027
Within Youth-oriented Setback?	
Land Area:	32,032 square feet/0.74 acres
Building?	Yes
Current Use:	Service Building
Theoretically Available?	Yes
Practicably Available?	Yes
Notes:	



Address:	16121 Renton-Maple Valley Road S.E.
Close to:	Cedar River
Assessor's Number:	30-23-06-9019
Within Youth-oriented Setback?	
Land Area:	30,717 square feet/0.71 acres
Building?	Yes
Current Use:	Single-family
Theoretically Available?	Yes
Practicably Available?	No
Notes:	



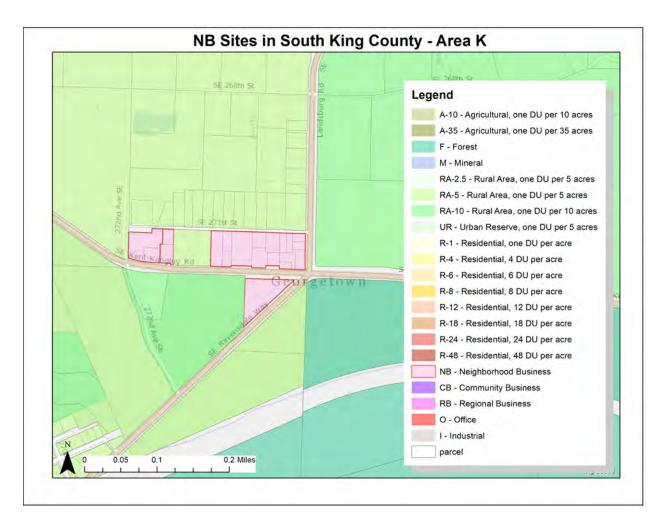


Address:	20250-276 <sup>th</sup> Avenue S.E.
Close to:	Hobart
Assessor's Number:	06-22-07-9037
Within Youth-oriented Setback?	No
Land Area:	59,917 square feet/1.38 acres
Building?	Yes
Current Use:	Convenience Store with Gas
Theoretically Available?	Yes
Practicably Available?	No
Notes: 7,091 sf, 1946	

Address:	278XX S.E. 204th Street
Close to:	Hobart
Assessor's Number:	06-22-07-9051
Within Youth-oriented Setback?	
Land Area:	49,002 square feet/1.12 acres
Building?	No
Current Use:	Vacant
Theoretically Available?	Yes
Practicably Available?	No
Notes:	

Address:	278XX S.E. 204th Street
Close to:	Hobart
Assessor's Number:	06-22-07-9132
Within Youth-oriented Setback?	No
Land Area:	34,691 square feet/0.80 acres
Building?	No
Current Use:	Vacant
Theoretically Available?	Yes
Practicably Available?	No
Notes:	

Address:	278XX S.E. 204th Street
Close to:	Hobart
Assessor's Number:	06-22-07-9133
Within Youth-oriented Setback?	No
Land Area:	31,468 square feet/0.72 acres
Building?	No
Current Use:	Vacant
Theoretically Available?	Yes
Practicably Available?	No
Notes:	





Address:	27524 S.E. Kent-Kangley Road
Close to:	Ravensdale
Assessor's Number:	25-22-06-9002
Within Youth-oriented Setback?	No
Land Area:	8,870 square feet/0.20 acres
Building?	Yes
Current Use:	Warehouse
Theoretically Available?	Yes
Practicably Available?	Yes
Notes:	



Address:	27204 S.E. Kent-Kangley Road
Close to:	Ravensdale
Assessor's Number:	25-22-06-9031
Within Youth-oriented Setback?	Yes
Land Area:	42,094 square feet/0.97 acres
Building?	Yes
Current Use:	Industrial
Theoretically Available?	No
Practicably Available?	No
Notes: Within 1,000 of Ravensdale Park	



Address:	27220 C.F. Kont Kongley Dood
Address:	27228 S.E. Kent-Kangley Road
Close to:	Ravensdale
Assessor's Number:	25-22-06-9032
Within Youth-oriented Setback?	Yes
Land Area:	14,443 square feet/0.33 acres
Building?	Yes
Current Use:	Single-family
Theoretically Available?	No
Practicably Available?	No
Notes: Within 1,000 of Ravensdale Park	



Address:	27402 S.E. Kent-Kangley Road
Close to:	Ravensdale
Assessor's Number:	25-22-06-9036
Within Youth-oriented Setback?	Yes
Land Area:	23,241 square feet/0.53 acres
Building?	Yes
Current Use:	Church
Theoretically Available?	No
Practicably Available?	No
Notes: Within 1,000 of Ravensdale Park	

Address:	274XX S.E. Kent-Kangley Road
Close to:	Ravensdale
Assessor's Number:	25-22-06-9037
Within Youth-oriented Setback?	Yes
Land Area:	10,875 square feet/0.25 acres
Building?	No
Current Use:	Vacant
Theoretically Available?	No
Practicably Available?	No
Notes: Within 1,000 of Ravensdale Park	



Address:	274XX S.E. Kent-Kangley Road
Close to:	Ravensdale
Assessor's Number:	25-22-06-9038
Within Youth-oriented Setback?	Yes
Land Area:	8,625 square feet/0.20 acres
Building?	Yes
Current Use:	Retail Store
Theoretically Available?	No
Practicably Available?	No
Notes: Within 1,000 of Ravensdale Park	



Address:	27506 C.E. Kont Kanglay Bood
Address:	27506 S.E. Kent-Kangley Road
Close to:	Ravensdale
Assessor's Number:	25-22-06-9040
Within Youth-oriented Setback?	Yes
Land Area:	16,225 square feet/0.37 acres
Building?	Yes
Current Use:	Single-family
Theoretically Available?	No
Practicably Available?	No
Notes: Within 1,000 of Ravensdale Park	



Address:	27534 S.E. Kent-Kangley Road
Close to:	Ravensdale
Assessor's Number:	25-22-06-9057
Within Youth-oriented Setback?	No
Land Area:	10,300 square feet/0.24 acres
Building?	Yes
Current Use:	Convenience Store without Gas
Theoretically Available?	Yes
Practicably Available?	No
Notes:	



Address:	27521 S.E. Kent-Kangley Road
Close to:	Ravensdale
Assessor's Number:	25-22-06-9064
Within Youth-oriented Setback?	No
Land Area:	7,250 square feet/0.17 acres
Building?	Yes
Current Use:	Single-family
Theoretically Available?	Yes
Practicably Available?	No
Notes:	



Address:	27515 S.E. 271st Street
Close to:	Ravensdale
Assessor's Number:	25-22-06-9076
Within Youth-oriented Setback?	No
Land Area:	14,500 square feet/0.33 acres
Building?	Yes
Current Use:	Single-family
Theoretically Available?	Yes
Practicably Available?	No
Notes:	



Address:	27218 S.E. Kent-Kangley Road
Close to:	Ravensdale
Assessor's Number:	25-22-06-9081
Within Youth-oriented Setback?	Yes
Land Area:	11,274 square feet/0.26 acres
Building?	Yes
Current Use:	Office
Theoretically Available?	No
Practicably Available?	No
Notes: Within 1,000 of Ravensdale Park	

Address:	271XX Landsburg Road S.E.
Close to:	Ravensdale
Assessor's Number:	25-22-06-9087
Within Youth-oriented Setback?	No
Land Area:	5,700 square feet/0.13 acres
Building?	No
Current Use:	Vacant
Theoretically Available?	Yes
Practicably Available?	Yes
Notes:	



Address:	27231 S.E. 271st Street
Close to:	Ravensdale
Assessor's Number:	25-22-06-9089
Within Youth-oriented Setback?	Yes
Land Area:	9,020 square feet/0.21 acres
Building?	Yes
Current Use:	Single-family
Theoretically Available?	No
Practicably Available?	No
Notes: Within 1,000 of Ravensdale Park	



Address:	27103 Landsburg Road S.E.
Close to:	Ravensdale
Assessor's Number:	25-22-06-9091
Within Youth-oriented Setback?	No
Land Area:	5,700 square feet/0.13 acres
Building?	Yes
Current Use:	Single-family
Theoretically Available?	Yes
Practicably Available?	No
Notes:	



Address:	27522 S.E. Kent-Kangley Road
Close to:	Ravensdale
Assessor's Number:	25-22-06-9097
Within Youth-oriented Setback?	No
Land Area:	4,680 square feet/0.11 acres
Building?	Yes
Current Use:	Warehouse
Theoretically Available?	Yes
Practicably Available?	Yes
Notes: Within 1,000 of Ravensdale Park	

Address:	27408 S.E. Kent-Kangley Road
Close to:	Ravensdale
Assessor's Number:	25-22-06-9098
Within Youth-oriented Setback?	Yes
Land Area:	37,200 square feet/0.85 acres
Building?	No
Current Use:	Vacant
Theoretically Available?	No
Practicably Available?	No
Notes: Within 1,000 of Ravensdale Park	



Address:	27525 S.E. 271st Street
Close to:	Ravensdale
Assessor's Number:	25-22-06-9099
Within Youth-oriented Setback?	No
Land Area:	5,600 square feet/0.13 acres
Building?	Yes
Current Use:	Single-family
Theoretically Available?	Yes
Practicably Available?	No
Notes:	

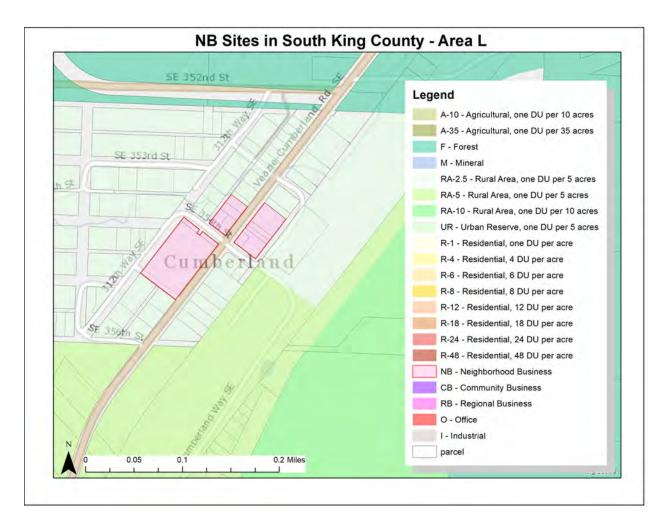


Address:	27510 S.E. Kent-Kangley Road
Close to:	Ravensdale
Assessor's Number:	25-22-06-9105
Within Youth-oriented Setback?	No
Land Area:	8,075 square feet/0.19 acres
Building?	Yes
Current Use:	Retail Store
Theoretically Available?	Yes
Practicably Available?	Yes
Notes: Within 1,000 of Ravensdale Park	

Address:	274XX S.E. 271st Street
Close to:	Ravensdale
Assessor's Number:	25-22-06-9109
Within Youth-oriented Setback?	Yes
Land Area:	11,200 square feet/0.26 acres
Building?	No
Current Use:	Vacant
Theoretically Available?	No
Practicably Available?	No
Notes: Within 1,000 of Ravensdale Park	



Address:	27519 S.E. Kent-Kangley Road
Close to:	Ravensdale
Assessor's Number:	36-22-06-9066
Within Youth-oriented Setback?	Yes
Land Area:	64,904 square feet/1.49 acres
Building?	Yes
Current Use:	Fire Station
Theoretically Available?	No
Practicably Available?	No
Notes: Within 1,000 of Ravensdale Park	





Address:	35317-314 <sup>th</sup> Way S.E.
Close to:	Cumberland
Assessor's Number:	18-71-40-0070
Within Youth-oriented Setback?	No
Land Area:	18,750 square feet/0.40 acres
Building?	Yes
Current Use:	Tavern
Theoretically Available?	Yes
Practicably Available?	No
Notes:	

Address:	35310-314 <sup>th</sup> Way S.E.
Close to:	Cumberland
Assessor's Number:	18-71-40-0095
Within Youth-oriented Setback?	No
Land Area:	64,469 square feet/1.48 acre
Building?	No
Current Use:	Vacant
Theoretically Available?	Yes
Practicably Available?	No
Notes:	



Address:	31302 S.E. 354 <sup>th</sup> Street
Close to:	Cumberland
Assessor's Number:	18-71-40-0105
Within Youth-oriented Setback?	No
Land Area:	3,750 square feet/0.09 acres
Building?	Yes
Current Use:	Convenience Store without Gas
Theoretically Available?	Yes
Practicably Available?	No
Notes: 4,000 sf, 1918	

Address:	353XX Veazie-Cumberland Road S.E.
Close to:	Cumberland
Assessor's Number:	18-71-40-0110
Within Youth-oriented Setback?	No
Land Area:	3,500 square feet
Building?	No
Current Use:	Single-family
Theoretically Available?	Yes
Practicably Available?	No
Notes:	



Address:	31312 S.E. 354 <sup>th</sup> Street
Close to:	Cumberland
Assessor's Number:	18-71-40-0115
Within Youth-oriented Setback?	No
Land Area:	15,000 square feet/0.34 acres
Building?	Yes
Current Use:	Single-family
Theoretically Available?	Yes
Practicably Available?	No
Notes: 2,570 sf, 1935	

Address:	312XX S.E. 354th Street
Close to:	Cumberland
Assessor's Number:	18-71-40-0275
Within Youth-oriented Setback?	No
Land Area:	6,000 square feet/0.14 acres
Building?	No
Current Use:	Right-of-way
Theoretically Available?	Yes
Practicably Available?	No
Notes: Owner of record is King County—Roads	



Address:	31218 S.E. 354 <sup>th</sup> Street
Close to:	Cumberland
Assessor's Number:	18-71-40-0395
Within Youth-oriented Setback?	No
Land Area:	5,500 square feet/0.13 acres
Building?	Yes
Current Use:	Single-family
Theoretically Available?	Yes
Practicably Available?	No
Notes: 1,530 sf, 1906	



Address:	35329 Veazie-Cumberland Road S.E.
Close to:	Cumberland
Assessor's Number:	18-71-40-0405
Within Youth-oriented Setback?	No
Land Area:	5,500 square feet/0.13 acres
Building?	Yes
Current Use:	Retail Store
Theoretically Available?	Yes
Practicably Available?	No
Notes: 1,300 square feet, 1910	

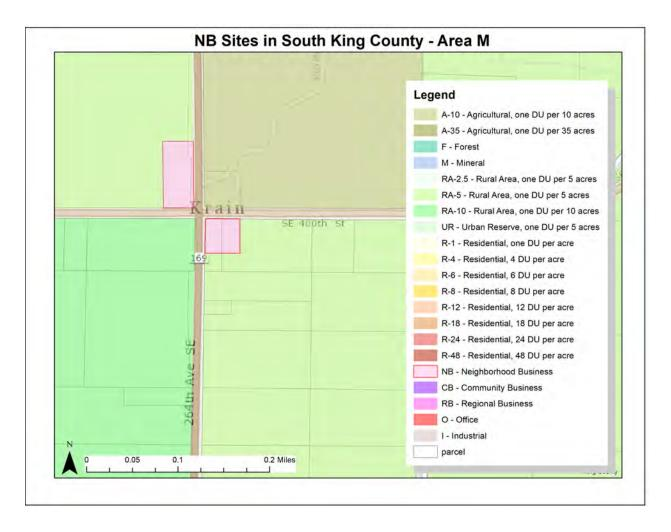


Address:	35327 Veazie-Cumberland Road S.E.
Close to:	Cumberland
Assessor's Number:	18-71-40-0415
Within Youth-oriented Setback?	No
Land Area:	5,500 square feet/0.13 acres
Building?	Yes
Current Use:	Warehouse
Theoretically Available?	Yes
Practicably Available?	No
Notes:	

Address:	353XX Veazie-Cumberland Road S.E.
Close to:	Cumberland
Assessor's Number:	18-71-40-0425
Within Youth-oriented Setback?	No
Land Area:	5,500 square feet/0.13 acres
Building?	No
Current Use:	Vacant
Theoretically Available?	Yes
Practicably Available?	No
Notes:	



Address:	35431 Veazie-Cumberland Road S.E.
Close to:	Cumberland
Assessor's Number:	28-21-07-9006
Within Youth-oriented Setback?	No
Land Area:	86,248 square feet/1.98 acres
Building?	Yes
Current Use:	Government Service
Theoretically Available?	Yes
Practicably Available?	No
Notes: Owner of record is Fire District #28	





Address:	39939-264 <sup>th</sup> Avenue S.E.
Close to:	Krain's Corner
Assessor's Number:	01-20-06-9025
Within Youth-oriented Setback?	No
Land Area:	59,860 square feet/1.37 acres
Building?	Yes
Current Use:	Restaurant
Theoretically Available?	Yes
Practicably Available?	No
Notes:	



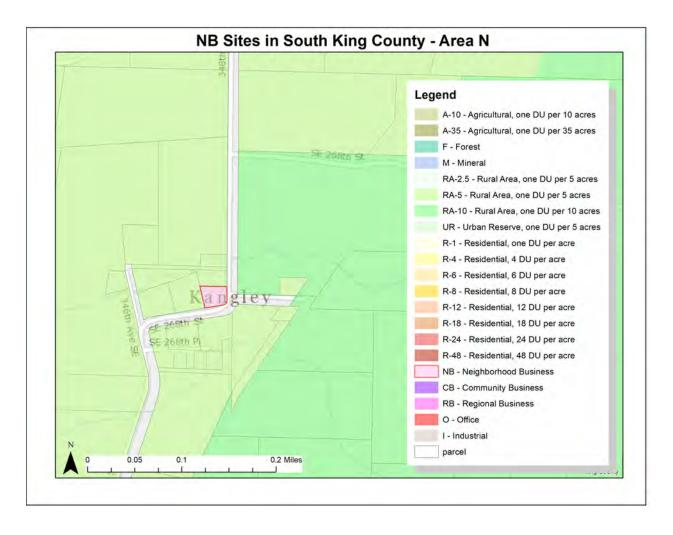
Address:	26422 S.E. 400 <sup>th</sup> Street
Close to:	Krain's Corner
Assessor's Number:	12-20-06-9026
Within Youth-oriented Setback?	No
Land Area:	158,558 square feet/3.64 acres
Building?	Yes
Current Use:	Single-family
Theoretically Available?	Yes
Practicably Available?	No
Notes:	



Address:	41604-264 <sup>th</sup> Avenue S.E.
Close to:	Krain's Corner
Assessor's Number:	13-20-06-9057
Within Youth-oriented Setback?	No
Land Area:	26,700 square feet/0.61 acres
Building?	Yes
Current Use:	Convenience Store with Gas
Theoretically Available?	Yes
Practicably Available?	No
Notes: 3,626 sf 1927	

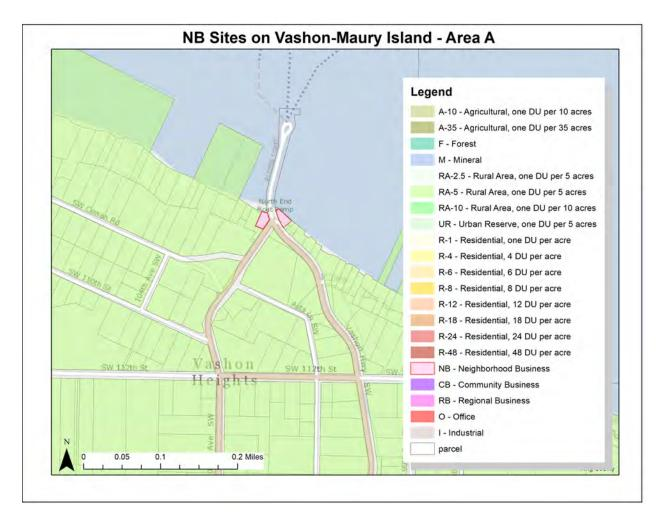


Address:	40016-264 <sup>th</sup> Avenue S.E.
Close to:	Krain's Corner
Assessor's Number:	12-20-06-9039
Within Youth-oriented Setback?	No
Land Area:	30,729 square feet/0.71 acres
Building?	Tear-down
Current Use:	Vacant
Theoretically Available?	Yes
Practicably Available?	Yes
Notes:	





Address:	34646 S.E. 268th St
Close to:	Kangley
Assessor's Number:	26-22-07-9063
Within Youth-oriented Setback?	No
Land Area:	12,191 square feet/0.28 acres
Building?	Yes
Current Use:	Single-Family
Theoretically Available?	Yes
Practicably Available?	No
Notes:	

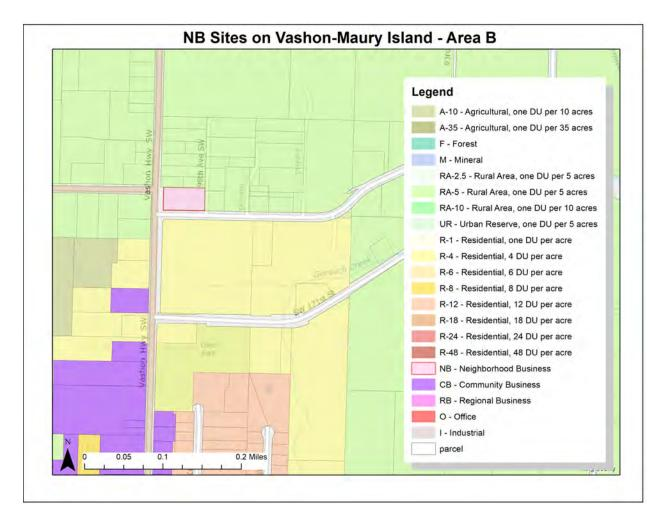




Address:	10824 Vashon Highway S.W.
Close to:	Vashon Heights
Assessor's Number:	88-87-00-0260
Within Youth-oriented Setback?	No
Land Area:	6,586 square feet/0.15 acres
Building?	Yes
Current Use:	Restaurant
Theoretically Available?	Yes
Practically Available?	No
Notes: 3,576 sf, 1954	



Address:	10811 Vashon Highway S.W.
Close to:	Vashon Heights
Assessor's Number:	88-87-00-0390
Within Youth-oriented Setback?	No
Land Area:	6,912 sf/0.16 acres
Building?	Yes
Current Use:	Single-family
Theoretically Available?	Yes
Practically Available?	No
Notes: 760 square feet, 1947	





Address:	9822 S.W. Gorsuch Road
Close to:	Town
Assessor's Number:	29-23-03-9127
Within Youth-oriented Setback?	Yes
Land Area:	43,560 square feet/1.0 acres
Building?	Yes
Current Use:	Community Services
Theoretically Available?	No
Practically Available?	No
Notes: Owner of record is Vashon Youth & Family Services	



NB SITES ON VASHON/MAURY—AREA C



Address:	84XX S.W. Quartermaster Drive
Close to:	Portage
Assessor's Number:	08-22-03-9049
Within Youth-oriented Setback?	No
Land Area:	7,896 square feet/0.18 acres
Building?	No
Current Use:	Vacant
Theoretically Available?	Yes
Practically Available?	No
Notes:	



Address:	84XX S.W. Quartermaster Drive
Close to:	Portage
Assessor's Number:	08-22-03-9065
Within Youth-oriented Setback?	No
Land Area:	8,399 square feet/0.19 acres
Building?	No
Current Use:	Vacant
Theoretically Available?	Yes
Practically Available?	No
Notes:	



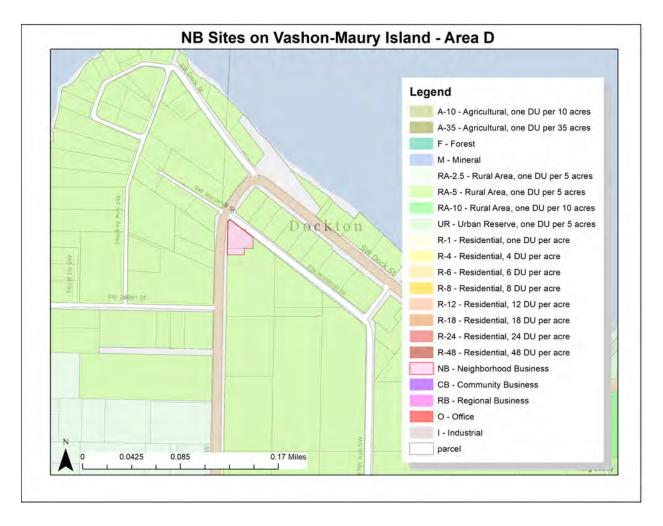
Address:	21931 Dockton Road S.W.
Close to:	Portage
Assessor's Number:	09-22-03-9004
Within Youth-oriented Setback?	No
Land Area:	73,400 square feet/1.69 acres
Building?	Yes
Current Use:	Shell Structure
Theoretically Available?	Yes
Practically Available?	No
Notes: 3,408 sf, 1900	



Address:	22001 Portage Way S.W.
Close to:	Portage
Assessor's Number:	09-22-03-9006
Within Youth-oriented Setback?	No
Land Area:	26,405 square feet/0.61 acres
Building?	Yes
Current Use:	Warehouse
Theoretically Available?	Yes
Practically Available?	No
Notes: 1,536 sf, 1961	



Address:	22725 Dockton Road S.W.
Close to:	Portage
Assessor's Number:	16-22-03-
Within Youth-oriented Setback?	No
Land Area:	16,931 square feet/0.39 acres
Building?	Yes
Current Use:	Service Station
Theoretically Available?	Yes
Practically Available?	No
Notes: 3,168 sf, 1948	



## NB SITES ON VASHON/MAURY—AREA $\boldsymbol{D}$

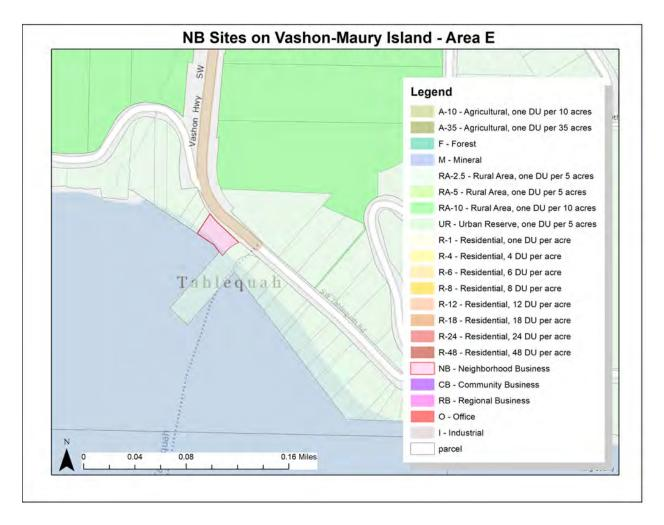


Address:	25908-99 <sup>th</sup> Avenue S.W.
Close to:	Dockton
Assessor's Number:	20-51-20-0170
Within Youth-oriented Setback?	Yes
Land Area:	11,186 square feet/0.26 acres
Building?	Yes
Current Use:	Single-family
Theoretically Available?	No
Practically Available?	No
Notes: Within 1,000 of Dockton Park	

## NB SITES ON VASHON/MAURY—AREA $\boldsymbol{D}$

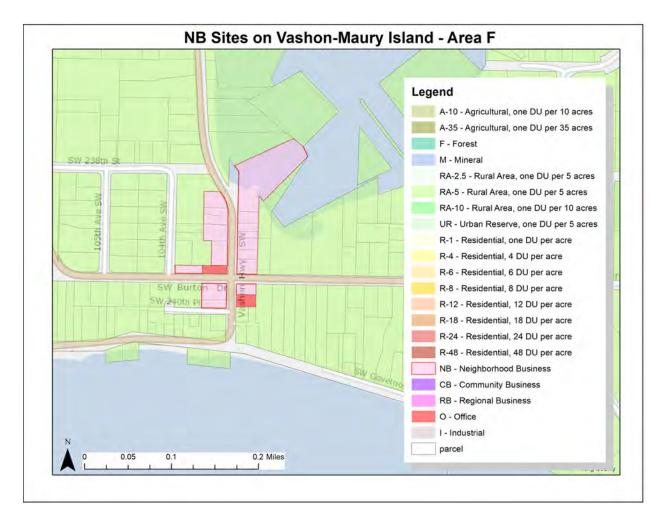


Address:	25914-99 <sup>th</sup> Avenue S.W.
Close to:	Dockton
Assessor's Number:	20-51-20-0176
Within Youth-oriented Setback?	Yes
Land Area:	2,408 square feet/0.06 acres
Building?	Yes
Current Use:	Public Utility
Theoretically Available?	No
Practically Available?	No
Notes: Within 1,000 feet of Dockton Park	





Address:	30121 Vashon Highway S.W.
Close to:	Tahlequah
Assessor's Number:	02-21-02-9045
Within Youth-oriented Setback?	No
Land Area:	12,622 square feet/0.29 acres
Building?	No
Current Use:	Vacant
Theoretically Available?	Yes
Practically Available?	No
Notes: Owner of record is State of Washington.	





Address:	23905 Vashon Highway S.W.
Close to:	Burton
Assessor's Number:	18-22-03-9042
Within Youth-oriented Setback?	No
Land Area:	15,000 square feet/0.34 square feet
Building?	Yes
Current Use:	Church
Theoretically Available?	Yes
Practically Available?	No
Notes:	



Address:	23831 Vashon Highway S.W.
Close to:	Burton
Assessor's Number:	18-22-03-9043
Within Youth-oriented Setback?	No
Land Area:	8,323 square feet/0.19 acres
Building?	Yes
Current Use:	Single-family
Theoretically Available?	Yes
Practically Available?	No
Notes: 1,410 sf, 1926	

#### [...no picture in Assessor's data base...]

Address:	23836 Vashon Highway S.W.
Close to:	Burton
Assessor's Number:	18-22-03-9063
Within Youth-oriented Setback?	No
Land Area:	6,000 square feet/0.14 acres
Building?	Uncertain—appears to be vacant
Current Use:	Uncertain
Theoretically Available?	Yes
Practically Available?	Yes
Notes:	



Address:	239XX Vashon Highway S.W.
Close to:	Burton
Assessor's Number:	18-22-03-9069
Within Youth-oriented Setback?	No
Land Area:	10,800 square feet/0.25 acres
Building?	No
Current Use:	Vacant
Theoretically Available?	Yes
Practically Available?	Yes
Notes:	



Address:	23819 Vashon Highway S.W.
Close to:	Burton
Assessor's Number:	18-22-03-9070
Within Youth-oriented Setback?	No
Land Area:	12,415 square feet/0.29 acres
Building?	Yes
Current Use:	Single-family
Theoretically Available?	Yes
Practically Available?	No
Notes: 1,770 sf, 1910	



Address:	23830 Vashon Highway S.W.
Close to:	Burton
Assessor's Number:	18-22-03-9104
Within Youth-oriented Setback?	No
Land Area:	8,276 square feet/0.19 acres
Building?	Yes
Current Use:	Multifamily
Theoretically Available?	Yes
Practically Available?	No
Notes: 13,432 sf, 1955	



Address:	239XX Vashon Highway S.W.
Close to:	Burton
Assessor's Number:	18-22-03-9106
Within Youth-oriented Setback?	No
Land Area:	8,400 square feet/0.19 acres
Building?	No
Current Use:	Vacant
Theoretically Available?	Yes
Practically Available?	Yes
Notes:	



Address:	239XX Vashon Highway S.W.
Close to:	Burton
Assessor's Number:	18-22-03-9109
Within Youth-oriented Setback?	No
Land Area:	7,200 square feet/0.17 acres
Building?	No
Current Use:	Vacant
Theoretically Available?	Yes
Practically Available?	Yes
Notes:	



Address:	23908 Vashon Highway S.W.
Close to:	Burton
Assessor's Number:	18-22-03-9117
Within Youth-oriented Setback?	No
Land Area:	4,800 square feet/0.11 acres
Building?	Yes
Current Use:	Office
Theoretically Available?	Yes
Practically Available?	No
Notes: 1,360 square feet, 1945	



Address:	23919 Vashon Highway S.W.
Close to:	Burton
Assessor's Number:	18-22-03-9118
Within Youth-oriented Setback?	No
Land Area:	15,000 square feet/0.34 acres
Building?	Yes
Current Use:	Service Building
Theoretically Available?	Yes
Practically Available?	No
Notes: 1,316 square feet, 1965	



Address:	10330 S.W. Burton Drive	
Close to:	Burton	
Assessor's Number:	18-22-03-9125	
Within Youth-oriented Setback?	No	
Land Area:	8,300 square feet/0.19 acres	
Building?	Yes	
Current Use:	Fire Station	
Theoretically Available?	Yes	
Practically Available?	No	
Notes: Owner of Record is Fire District 13		



Address:	23825 Vashon Highway S.W.
Close to:	Burton
Assessor's Number:	18-22-03-9166
Within Youth-oriented Setback?	No
Land Area:	6,322 square feet/0.15 acres
Building?	Yes
Current Use:	Single-family
Theoretically Available?	Yes
Practically Available?	No
Notes: 1,192 square feet, 1900	

## NB SITES ON VASHON/MAURY—AREA F



Address:	24002 Vashon Highway S.W.
Close to:	Burton
Assessor's Number:	19-22-03-9016
Within Youth-oriented Setback?	Yes
Land Area:	8,040 square feet/0.18 acres
Building?	Yes
Current Use:	Retail
Theoretically Available?	No
Practically Available?	Yes
Notes: 4,048 square feet, 1906	

# NB SITES ON VASHON/MAURY—AREA F

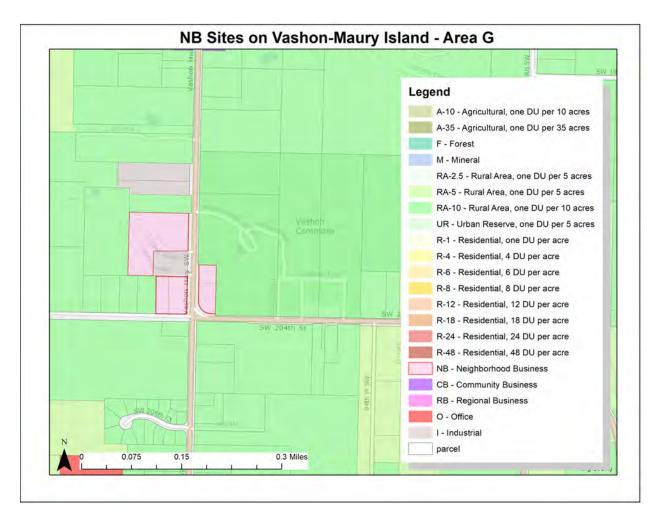


Address:	24015 Vashon Highway S.W.
Close to:	Burton
Assessor's Number:	19-22-03-9029
Within Youth-oriented Setback?	No
Land Area:	7,500 square feet/0.17 acres
Building?	Yes
Current Use:	Single-family
Theoretically Available?	Yes
Practically Available?	No
Notes: 2,230 square feet, 1900	

## NB SITES ON VASHON/MAURY—AREA F



Address:	24007 Vashon Highway S.W.
Close to:	Burton
Assessor's Number:	19-22-03-9032
Within Youth-oriented Setback?	No
Land Area:	15,000 square feet/0.34 acres
Building?	Yes
Current Use:	Bed and Breakfast
Theoretically Available?	Yes
Practically Available?	No
Notes: 3,363 SF, 1991	





Address:	20312 Vashon Highway S.W.
Close to:	Center
Assessor's Number:	05-22-03-9030
Within Youth-oriented Setback?	Yes
Land Area:	30,650 square feet/0.70 acres
Building?	Yes
Current Use:	Restaurant
Theoretically Available?	No
Practically Available?	No
Notes: Within 1,000 feet of Vashon Commons	



Address:	20304 Vashon Highway S.W.
Close to:	Center
Assessor's Number:	05-22-03-9100
Within Youth-oriented Setback?	Yes
Land Area:	20,700 square feet/0.48 acres
Building?	No
Current Use:	Vacant
Theoretically Available?	No
Practically Available?	No
Notes: Within 1,000 feet of Vashon Commons	



Address:	20317 Vashon Highway S.W.
Close to:	Center
Assessor's Number:	06-22-03-9074
Within Youth-oriented Setback?	Yes
Land Area:	43,120 square feet/0.99 acres
Building?	Yes
Current Use:	Service Building
Theoretically Available?	No
Practically Available?	No
Notes: Within 1,000 feet of Vashon Commons	

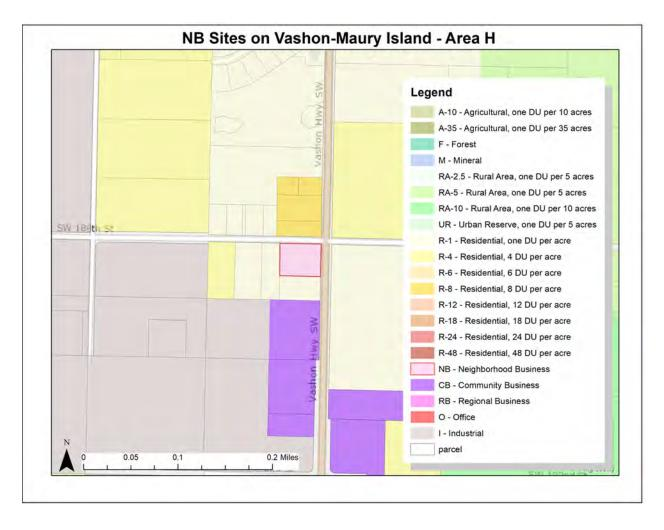


Address:	20211 Vashon Highway S.W.
Close to:	Center
Assessor's Number:	06-22-03-9128
Within Youth-oriented Setback?	Yes
Land Area:	183,387 square feet/4.21 acres
Building?	Yes
Current Use:	Retail
Theoretically Available?	No
Practically Available?	No
Notes: Within 1,000 feet of Vashon Commons	



Address:	100XX S.W. 204 <sup>th</sup> Street
Close to:	Center
Assessor's Number:	06-22-03-9185
Within Youth-oriented Setback?	Yes
Land Area:	29,333 square feet/0.67 acres
Building?	No
Current Use:	Vacant
Theoretically Available?	No
Practically Available?	No
Notes: Within 1,000 feet of Vashon Commons	

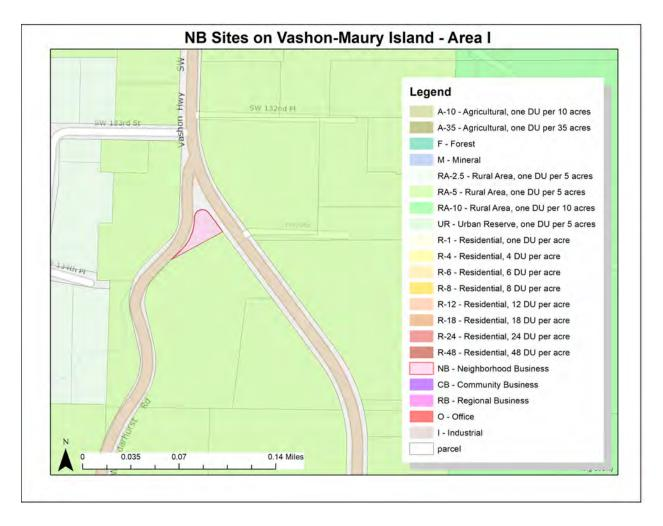
#### NB SITES ON VASHON/MAURY—AREA H





Address:	9915 S.E. 188 <sup>th</sup> Street
Close to:	Town
Assessor's Number:	31-23-03-9095
Within Youth-oriented Setback?	No
Land Area:	41,359 square feet/0.95 acres
Building?	Yes
Current Use:	Single-family
Theoretically Available?	Yes
Practically Available?	No
Notes: 3,960 sf, 1927	

#### NB SITES ON VASHON/MAURY—AREA



## NB SITES ON VASHON/MAURY—AREA I



Address:	13401 Vashon Highway S.W.
Close to:	Jack's Corner
Assessor's Number:	18-23-03-9097
Within Youth-oriented Setback?	No
Land Area:	11,938 square feet/0.27 acres
Building?	Yes
Current Use:	Office
Theoretically Available?	Yes
Practically Available?	No
Notes:	