

KING COUNTY

1200 King County Courthouse 516 Third Avenue Seattle, WA 98104

Signature Report

February 13, 2017

Ordinance 18454

	Proposed No. 2017-0004.1 Sponsors Dembowski
1	AN ORDINANCE adopting and ratifying Growth
2	Management Planning Council Motion 16-1.
3	BE IT ORDAINED BY THE COUNCIL OF KING COUNTY:
4	SECTION 1. Findings:
5	A. Growth Management Planning Council Motion 16-1 recommends that Urban
6	Growth Area Map and the Potential Annexation Area Map in the 2012 King County
7	Countywide Planning Policies be amended as depicted on the maps attached to Motion
8	16-1.
9	B. On September 28, 2016, the Growth Management Planning Council
10	unanimously adopted Motion 16-1, which recommends that the 2012 King County
11	Countywide Planning Policies be amended to adjust the Urban Growth Area boundary for
12	three technical amendments that involve road right-of-way adjustments and one
13	substantive amendment to contract the Urban Growth Area boundary from the city of
14	Issaquah's Potential Annexation Area at East Cougar Mountain.
15	SECTION 2. The amendments to the 2012 King County Countywide Planning

- Policies, as shown in Attachment A to this ordinance, are hereby adopted by King County
- and ratified on behalf of the population of unincorporated King County.

18

Ordinance 18454 was introduced on 1/17/2017 and passed by the Metropolitan King County Council on 2/13/2017, by the following vote:

Yes: 9 - Mr. von Reichbauer, Mr. Gossett, Ms. Lambert, Mr. Dunn, Mr. McDermott, Mr. Dembowski, Mr. Upthegrove, Ms. Kohl-Welles and Ms. Balducci

No: 0 Excused: 0

> KING COUNTY COUNCIL KING COUNTY, WASHINGTON

J. Joseph McDermott, Chair

ATTEST:

Melani Pedroza, Acting Clerk of the Council

APPROVED this 34th day of February 2017.

Dow Constantine, County Executive

Attachments: A. GMPC Motion No. 16-1

9/28/16

1 2

24 25

26

39 40 41

42 43

37

38

Sponsored By: Executive Committee

GMPC MOTION NO. 16-1

A MOTION amending the 2012 King County Countywide Planning Policies: addressing changes to the Urban Growth Area of King County and the resulting changes to the Urban Growth Boundary map and Potential Annexation Area map.

WHEREAS, the Washington State Growth Management Act, RCW 36.70A.110 requires counties to designate an urban growth area within which urban growth shall be encouraged and outside of which growth can occur if it is not urban in nature; and

WHEREAS, Countywide Planning Policy G-1 recognizes that King County may initiate amendments to the Urban Growth Area; and

WHEREAS; the King County Executive and the King County Council request the Growth Management Planning Council consider the attached amendments to the Urban Growth Area for eventual adoption by the King County Council and ratification by the cities; and

WHEREAS, Countywide Planning Policies DP-15 – DP-18 outline criteria for changes to the Urban Growth Area; and

WHEREAS, on May 25, 2016, the Growth Management Planning Council received a briefing on all of the potential changes to the Urban Growth Area under consideration by the King County Transportation, Economy, and Environment Committee; and

WHEREAS, on September 20, 2016, the King County Transportation, Economy, and Environment Committee recommended the following amendments to the Urban Growth Area be considered by the King County Council as part of their approval of the 2016 King County Comprehensive Plan.

NOW THEREFORE BE IT RESOLVED that the Growth Management Planning Council of King County hereby recommends that the 2012 King County Countywide Planning Policies Urban Growth Boundary Map and the Potential Annexation Areas Map be amended as depicted on the attached maps.

Dow Constantine, Chair, Growth Management Planning Council

ATTACHMENTS

Maps to Be Amended (with technical fixes to titles, as noted below)

Growth Management Planning Council Urban Growth <u>Area</u> Boundary <u>— Countywide</u> Planning Policies, September 2016

Potential Annexation Areas __ Countywide Planning Policies October 2015, September 2016

<u>For Reference – Detailed Site Maps Showing Specific Amendments to Urban Growth</u> Area Boundary, as well as Amendment to East Cougar Potential Annexation Area

Urban Growth Area Contraction and Revision to Potential Annexation Area – East Cougar Mountain

Urban Growth Area Technical Amendment – SE 240th Street

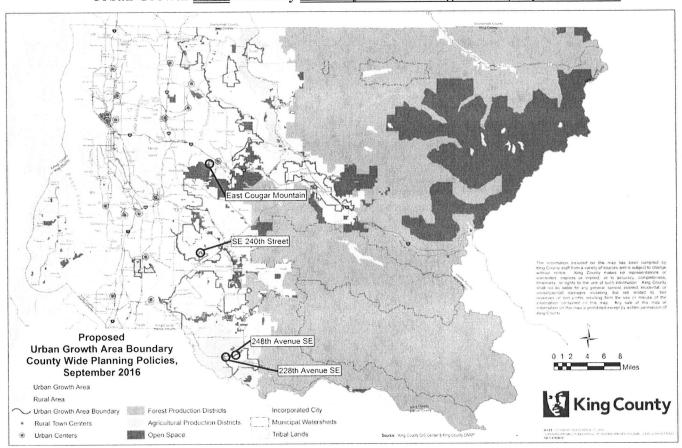
Urban Growth Area Technical Amendment – 248th Ave SE

Urban Growth Area Technical Amendment – 228th Ave SE

Maps to Be Amended (with technical fixes to titles, as noted below)

Note: Call out boxes to be removed following adoption by GMPC

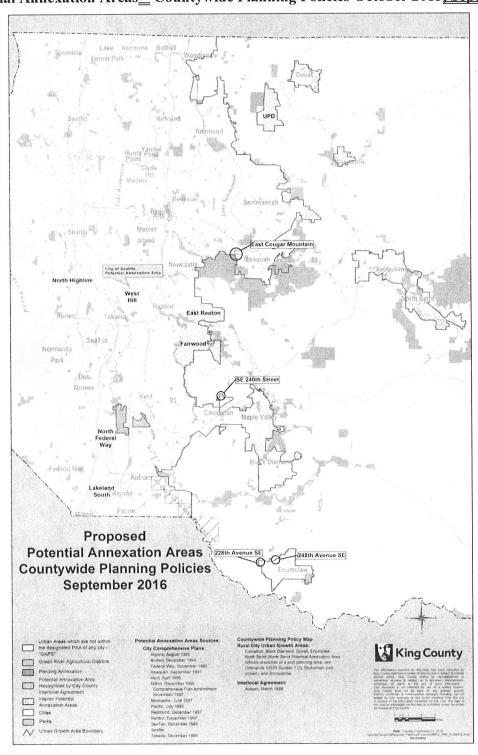
Growth Management Planning Council
Urban Growth <u>Area</u> Boundary <u>— Countywide Planning Policies, September 2016</u>



Maps to Be Amended (with technical fixes to titles, as noted below)

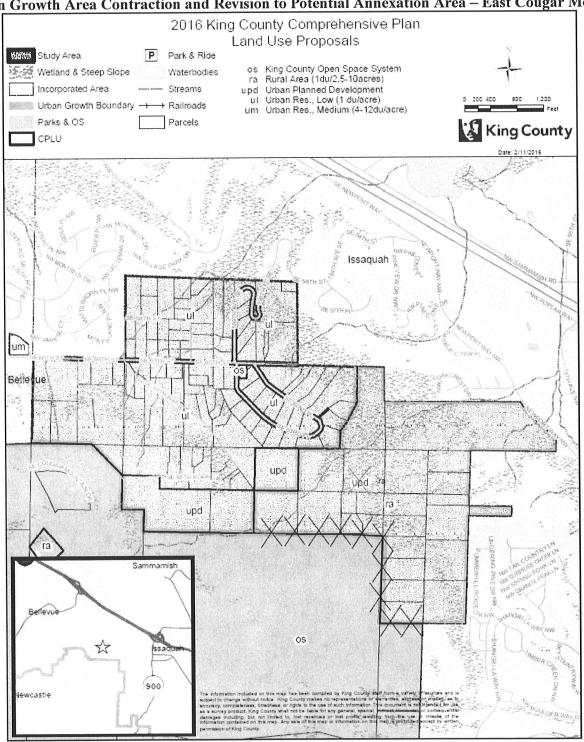
Note: Call out boxes to be removed following adoption by GMPC

Potential Annexation Areas __ Countywide Planning Policies October 2015, September 2016



For Reference - Detailed Site Maps Showing Specific Amendments to Urban Growth Area Boundary, as well as Amendment to East Cougar Potential Annexation Area

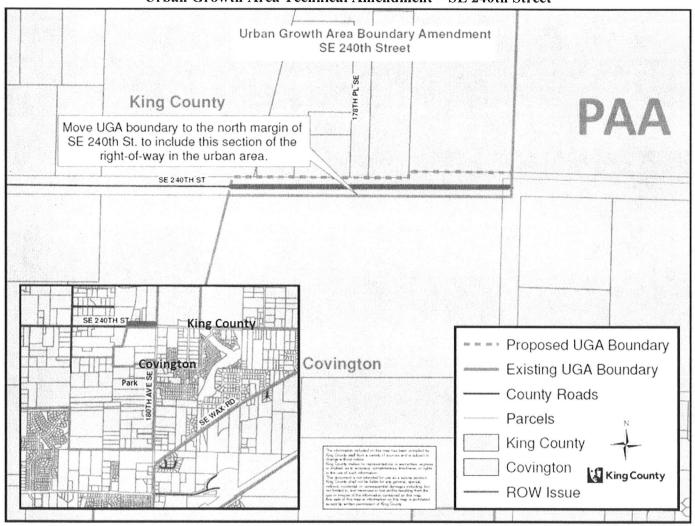
Urban Growth Area Contraction and Revision to Potential Annexation Area - East Cougar Mountain



Note: This change adds parcels to King County's unincorporated rural area. It also removes these same parcels from the City of Issaquah's Potential Annexation Area.

<u>For Reference – Detailed Site Maps Showing Specific Amendments to Urban Growth Area Boundary, as well as Amendment to East Cougar Potential Annexation Area</u>

Urban Growth Area Technical Amendment – SE 240th Street



<u>For Reference – Detailed Site Maps Showing Specific Amendments to Urban Growth Area Boundary, as well as Amendment to East Cougar Potential Annexation Area</u>

Urban Growth Area Technical Amendment – 248th Ave SE Urban Growth Area Boundary Amendment 248th Avenue SE MCHUGH AVE King County Move UGA boundary to the west margin of 248th Ave SE to include this section of the right-of-way in the urban area. - Proposed UGA Boundary Enumclaw **Existing UGA Boundary** - County Roads Parcels SE 436th St King County Enumclaw King County ROW Issue

<u>For Reference – Detailed Site Maps Showing Specific Amendments to Urban Growth Area Boundary, as</u> well as Amendment to East Cougar Potential Annexation Area

Urban Growth Area Technical Amendment – 228th Ave SE Urban Growth Area Boundary Amendment 228th Avenue SÉ King County SE 436TH ST Move UGA boundary to the east margin of 228th Ave SE to exclude this section of the right-of-way from the urban area. SE 438TH ST 228TH AVE SE Proposed UGA Boundary Existing UGA Boundary County Roads Parcels Enumclaw King County Enumclaw King County - ROW Issue