Tolt River Corridor Plan

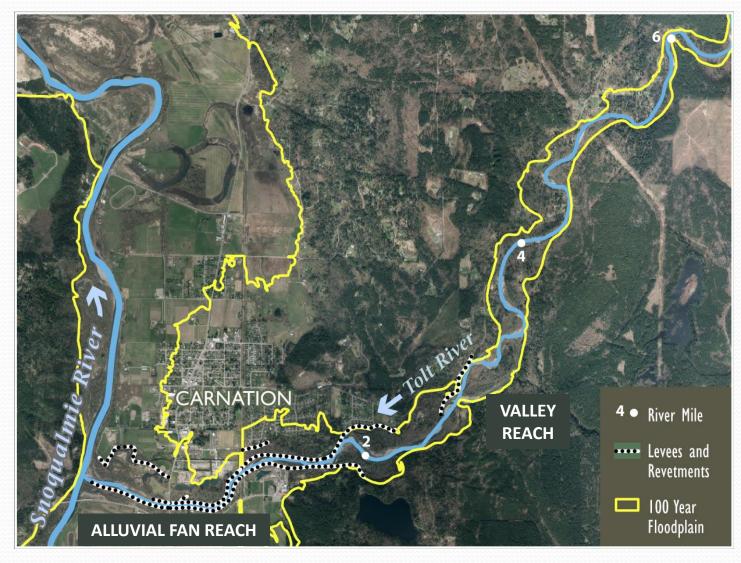
Flood Control District Board of Supervisors March 16, 2015







Planning Area



Key Conditions and Problems

- Flooding
 - Deep and fast flow areas
 - Homes access cut off
- Channel Migration
 - Lateral migration
 - Avulsions
 - Breach hazards
- Landslides
- Impaired Habitat



SR 203 overtopping isolates Carnation



Levee breach (Tolt 1.1)

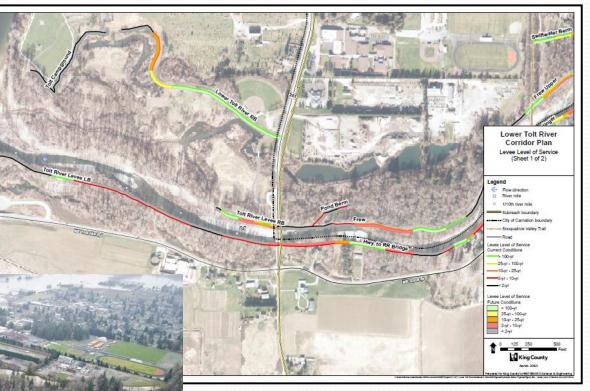


Channel migration (San Souci)

Alluvial Fan Reach

Key Risks

- Flood hazards
- Breach hazards
- Risks to transportation



Mapping of levee level of service



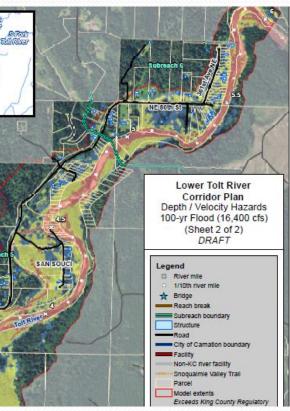
Levee breach and SR 203 flooding, Jan. 2009

Valley Reach

Key Risks

- Channel migration and avulsion hazards
- Deep and fast flow hazards
- Isolation and restricted access





Mapping of deep and fast flow areas

Valley reach, January 2015

January 5, 2015



Tolt River Road inundated



Frew levee overtopping



Flooding and erosion threatened homes



Tolt Hill Road inundated



- Levees unstable, do not contain floodwaters
- 60 homes in high risk areas
- 40 homes isolated at 2-year flow
- Hwy 203 and Tolt River Road subject to inundation and potential channel migration hazards
- Gravel build up worsening conditions
- Habitat impaired, especially in lower 2 river miles

<u>Goal 1</u>

Reduce risks from flood and channel migration hazards

- Consider future sediment accumulation and climate change
- Reduce levee breach hazards
- Mitigate risks from channel migration and avulsion hazards
- Consider risks over a long time horizon

<u>Goal 2</u>

Reduce long-term costs of flood hazard management

- Implement sustainable solutions
- Reduce facility maintenance and repair costs

<u>Goal 3</u>

Improve salmonid habitat and restore natural river processes

- Protect and improve floodplain habitats and off-channel connections
- Protect and improve instream aquatic habitat
- Protect and improve riparian habitat

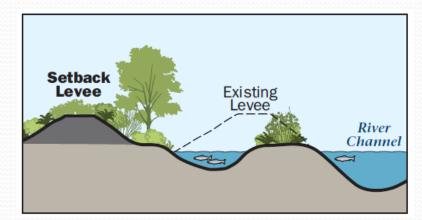
<u>Goal 4</u>

Incorporate stakeholder and community input into the Corridor Planning process.

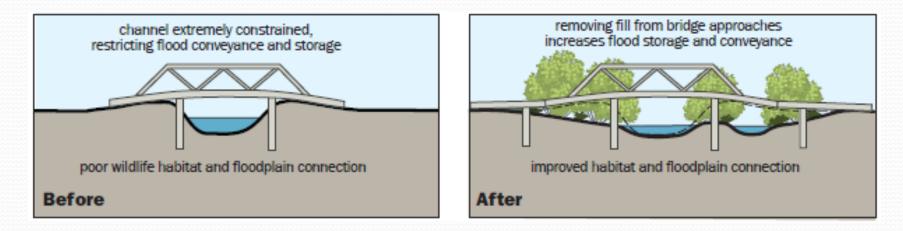
- Involve the community and stakeholders and incorporate their input
- Provide equitable outcomes to all in the community

Floodplain management tools

- Levee setbacks
- Raise or reconstruct levees and revetments in their current location
- Maintain and repair existing levees and revetments
- Bridge and road modifications



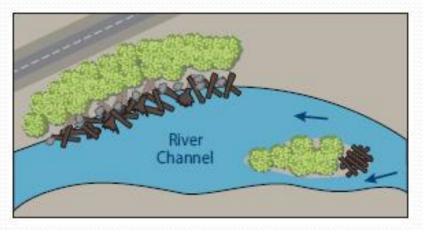
Levee Setback




Bridge Improvement

Floodplain management tools

- New in-stream structures
- Gravel removal
- Removal of non-functioning levees and revetments
- Home buyouts and open space acquisition



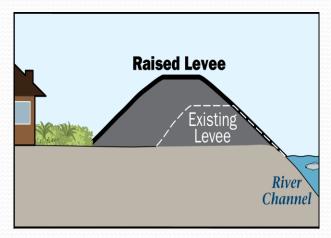
In-stream Structures



Home Buyout

Approach 1. Prevent flooding and channel migration

- Rebuild levees and roads in their current locations to higher standards
- Limit natural flooding processes





Example of levee reconstruction adjacent to river (Green River)

Approach 2. Continue Existing Management Practices



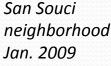
Tolt River emergency repair Jan. 2009

- Repair damages after they occur
- Make targeted improvements where possible

Approach 3. Accommodate natural river processes

- Levee setbacks
- Extensive home buyouts in the most hazardous areas
- Allow the river to naturally store and convey flood waters and sediment





More room for floodwaters and sediment

Setback levee

Lower Tolt River Floodplain Reconnection Project

Community and Stakeholder Input

- Many "one on one" meetings, site visits
 - Residents
 - Large landowners Remlinger, Girl Scout Camp
 - City of Carnation
 - Snoqualmie Tribe
 - Snoqualmie Forum
- Jan. 15 stakeholder workshop and public meeting
- Have discussed goals, objectives, approaches, tools

Community and Stakeholder Input

We have heard...

- Support for general approach
 - Use of technical information
 - Extensive public engagement
 - Stakeholder working sessions
- Significant interest and comments on:
 - Gravel management
 - Buyouts
 - Off-site impacts of projects
 - Multi-objective projects

March 16, 2015 Board of Supervisors

Tolt River Corridor Plan



Questions? Discussion?

Clint Loper Snoqualmie Basin Supervisor <u>clint.loper@kingcounty.gov</u> (206) 477-4757