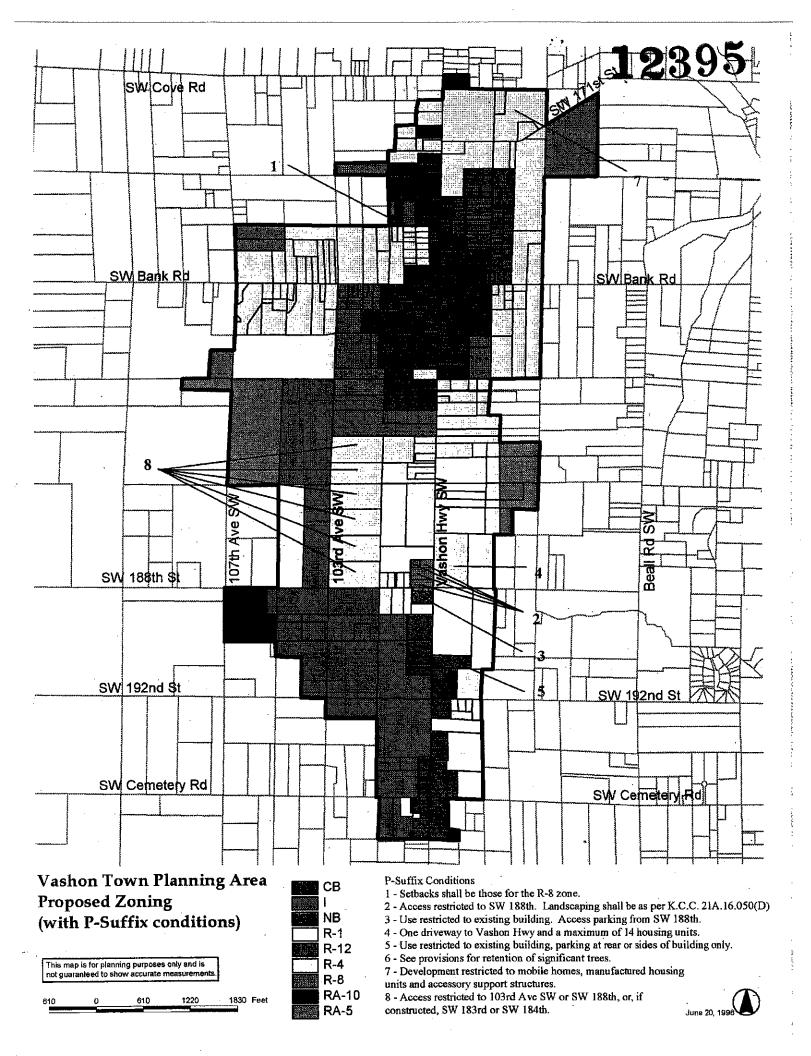
# Attachment D

# Vashon Town Plan Area Zoning

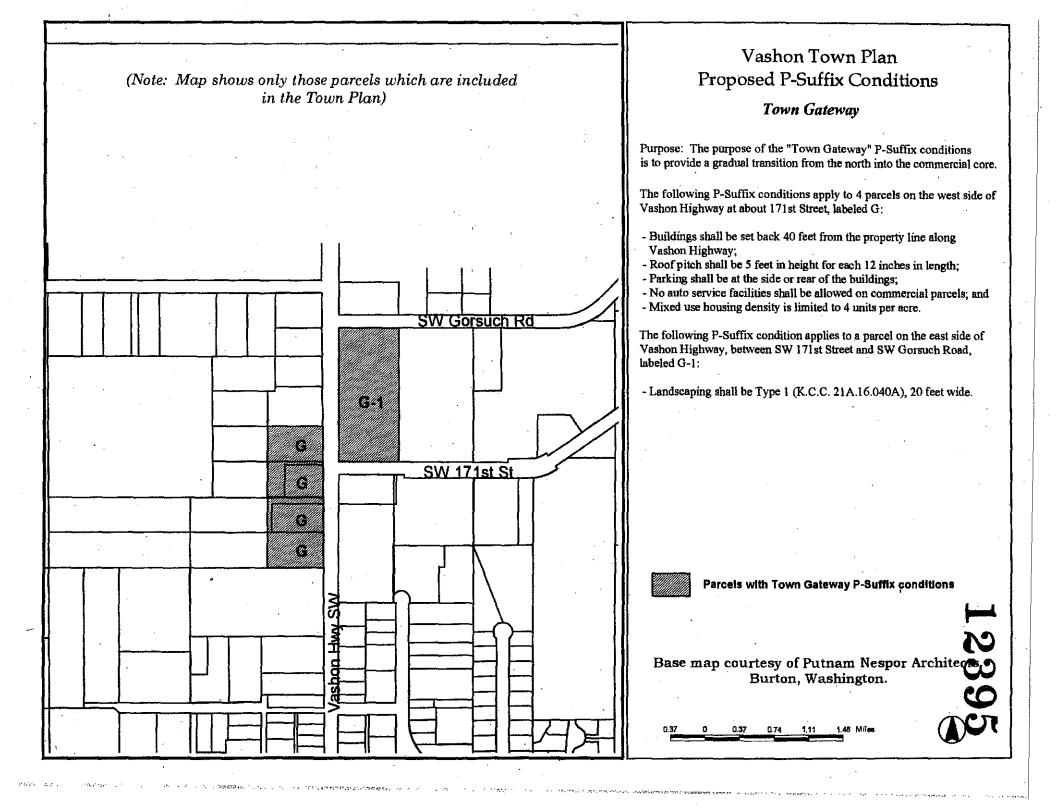


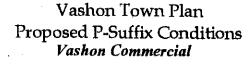
# 12395

#### Attachment 2b

## <u>Vashon Town Plan</u> <u>Potential Zoning on R-8 zoned properties</u>

On all property zoned R-8 the density may be increased to that of the R-12 zone if the housing to be developed is designated for low income, elderly or disabled.





Purpose: The purposes of the Vashon Commercial P-Suffix conditions are to 1) maintain and promote the compact commercial, including infill development that is on an intimate and human scale, and 2) to ensure a safe, convenient walkable Town where visits among places in Town are not dependent on the automobile.

Development Standards: The following P-Suffix conditions shall apply to uses locating within the Vashon Commercial designation.

1. Buildings fronting on streets, parking lots and pedestrian ways shall meet the following criteria.

A. Buildings shall not be set back over 10 feet from property lines, except to provide for landscaping, courtyards and other pedestrian or seating areas, and outdoor eating areas.

B. An exterior deck shall be required on the second floor of new mixed use buildings for each residential unit within the building, excluding those units facing north. Each deck shall have a minimum dimension of six feet (depth) by ten feet (width).

C. Building height shall not exceed two stories or a maximum of 35 feet as measured by K.C.C. 21A.12.050(C).

D. Building wall facing \_\_\_\_\_\_, a primary pedestrian street, shall have openings comprising not less than 60% of the width facing the street. No more than 20 feet of continuous width shall be without openings. Eligible openings include windows, doors, or other openings which provide vision through the wall starting no higher than 42 inches and stopping no lower than 72 inches above the adjacent floor line nearest grade.

E. Walkways internal to a private development shall connect to public walkways.

F. Building facades which occupy the full width of street frontages are preferred. Where facade continuity is interrupted by a parking lot(s) or lot entrance(s), such parking lots or entrances shall not occupy more than the lesser of 60 feet or 30% of the lot width in the first 60 feet of streetabutting lot depth, provided this limitation may be increased by up to 15 feet to provide sidewalks and entrance landscaping.

2. New developments or alterations to an existing building which are valued in excess of 50% of the prealteration assessed value, shall provide at least the following public features:

 A. Street trees with planting areas (spacing and specie consistent with existing street trees).

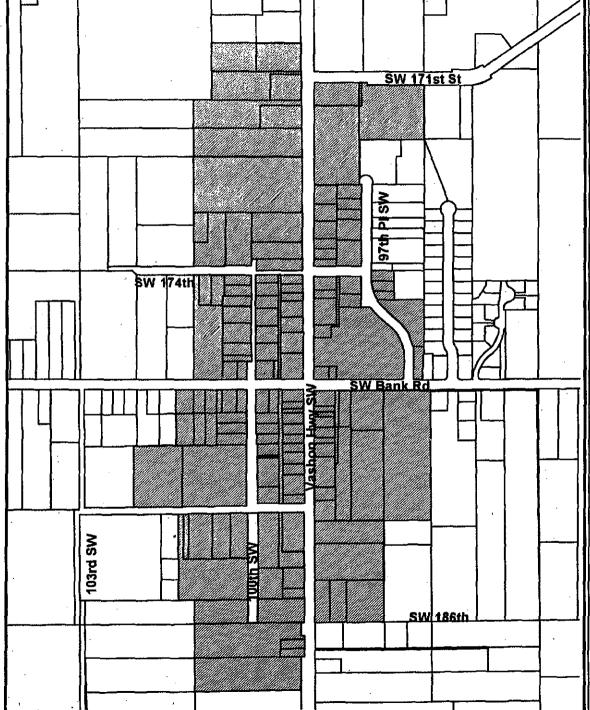
B. Roof or canopies shall be provided over at least a 5 foot width of building-abutting sidewalk along the full length of at least one facade of the building.

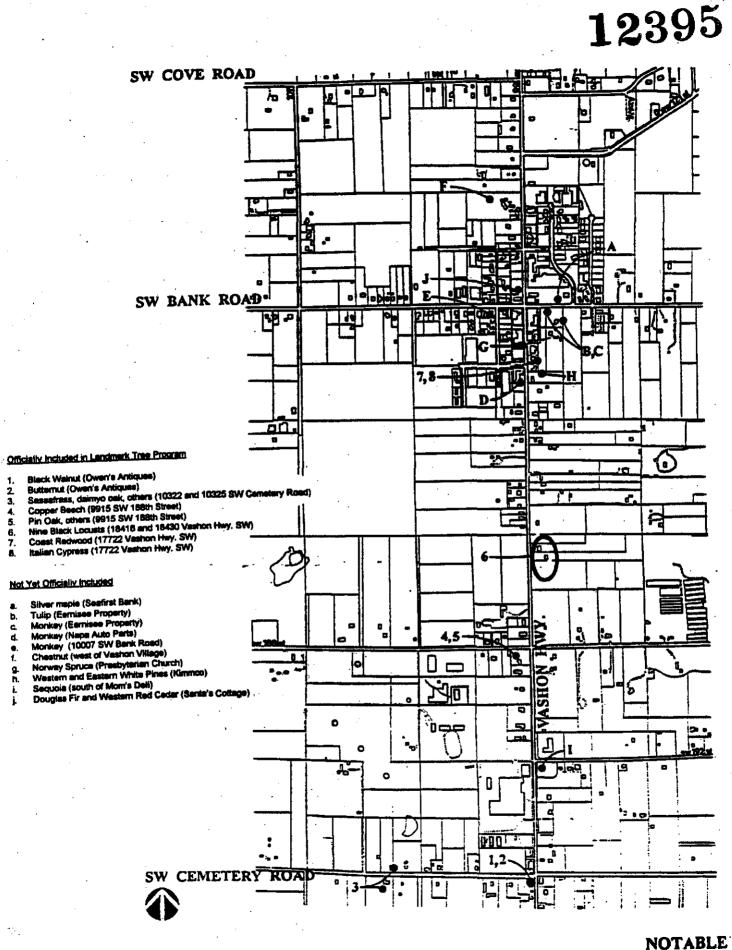
C. Covered facade indentations adjacent to public sidewalks shall occur we least once every 50 feet of street frontage and each indentation shall have an area of at least 64 square feet with a depth of at least 6 feet.

D. Mid-block pedestrian connections, a minimum of 8 feet wide, connecting the public sidewalk with another street, alley or other public space.

E. Street furniture providing at least 4 seats for every 100 feet of frontage.

Base map courteay of Putnam Nespor Architects, Burton, Washington





Vashon Town Plan

TREES FIGURE 6 CV - Do Pass PASSED 10-0, RMK, LP, CS excused 12395 VTP Amendment

#1

Introduced by:

Chris

July 15, 1996

Vashon Town Plan - Chapter IV, Policy Recommendations, Land Use

AMENDMENT TO THE VASHON TOWN PLAN, CHAPTER IV, POLICY RECOMMENDATIONS, LAND USE

Page 8, amend policy L-3 to read as follows:

L-3 The boundaries of the Rural Town land use (Rural Town of Vashon) shall be

as described in Figure 1, amending the 1994 King County Comprehensive Plan

Land Use Map.

9. 10 11

1

2

3 4

5

6

7

8

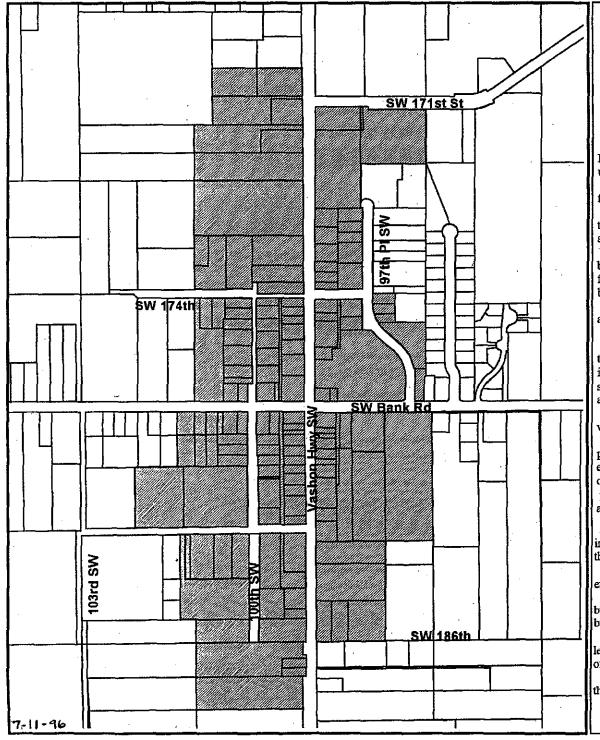
**Rationale:** The Prosecutor's Office recommended that this technical change be made to policy L-3 in order to make clearer the relationship between the adopted Comprehensive Plan and land use and the land use map found in Figure 1

SSED 8-0 PVR, RMK, CS, RS, LP excused	12395
· · · · · · · · · · · · · · · · · · ·	VTP Amendme #2
July 15, 1996	Chris Vance
AMENDMENT TO THE VASHON TOWN PLAN AF	REA ZONING
Amend the "Vashon Town Plan Area Zoning, Vashon (	Commercial P-Suffix Conditic
to read "Vashon Town Plan Area Zoning, Town Core -	P-Suffix Conditions" (see
attached Map).	
<b>Rationale:</b> The Prosecutor's Office recommended the this area of the Rural Town to clarify that the properties conditions would apply may be zoned other than comme	s to which these P-Suffix
this area of the Rural Town to clarify that the properties	s to which these P-Suffix
this area of the Rural Town to clarify that the properties	s to which these P-Suffix
this area of the Rural Town to clarify that the properties	s to which these P-Suffix
this area of the Rural Town to clarify that the properties	s to which these P-Suffix
this area of the Rural Town to clarify that the properties	s to which these P-Suffix
this area of the Rural Town to clarify that the properties	s to which these P-Suffix

and the second sec

らんのこう

G:\judy vtp4 7:40 AM 7/11/96



## Vashon Town Plan Proposed P-Suffix Conditions *Town Core*

Purpose: The purposes of the Town Core P-Suffix conditions are to 1) maintain and promote the compact commercial, including infill development that is on an intimate and human scale, and 2) to ensure a safe, convenient walkable Town where visits among places in Town are not dependent on the automobile.

Development Standards: The following P-Suffix conditions shall apply to uses locating within the Town Core designation.

1. Buildings fronting on streets, parking lots and pedestrian ways shall meet the following criteria.

A. Buildings shall not be set back over 10 feet from property lines, except to provide for landscaping, courtyards and other pedestrian or seating areas, and outdoor eating areas.

B. An exterior deck shall be required on the second floor of new mixed use buildings for each residential unit within the building, excluding those units facing north. Each deck shall have a minimum dimension of six feet (depth) by ten feet (width).

C. Building height shall not exceed two stories or a maximum of 35 feet as measured by K.C.C. 21A.12.050(C).

D. Building wall facing \_\_\_\_\_\_, a primary pedestrian street, shall have openings comprising not less than 60% of the width facing the street. No more than 20 feet of continuous width shall be without openings. Eligible openings include windows, doors, or other openings which provide vision through the wall starting no higher than 42 inches and stopping no lower than 72 inches above the adjacent floor line nearest grade.

E. Walkways internal to a private development shall connect to public walkways.

F. Building facades which occupy the full width of street frontages are preferred. Where facade continuity is interrupted by a parking lot(s) or lot entrance(s), such parking lots or entrances shall not occupy more than the lesser of 60 feet or 30% of the lot width in the first 60 feet of streetabutting lot depth, provided this limitation may be increased by up to 15 feet to provide sidewalks and entrance landscaping.

2. New developments or alterations to an existing building which are valued in excess of 50% of the prealteration assessed value, shall provide at least two of the following public features:

A. Street trees with planting areas (spacing and specie consistent with existing street trees).

B. Roof or canopies shall be provided over at least a 5 foot width of building-abutting sidewalk along the full length of at least one facade of the building.

C. Covered facade indentations adjacent to public sidewalks shall occur at least once every 50 feet of street frontage and each indentation shall have an area of at least 64 square feet with a depth of at least 6 feet.

D. Mid-block pedestrian connections, a minimum of 8 feet wide, connecting the public sidewalk with another street, alley or other public space.


E. Street furniture providing at least 4 seats for every 100 feet of frontage.

Base map courtesy of Putnam Nespor Architects, Burton, Washington

and a second stand of the second stand stand stands and the second stand s

CV - Do Pass

PASSED 8-0 RMK, PVR, CS, RS, LP excused



12395

2 3 4

5

6

7

8

9

10

11

12

1

AMENDMENT TO THE VASHON TOWN PLAN AREA ZONING

Amend the Vashon Town Plan Area Zoning, Town Gateway - P-Suffix Conditions map

Introduced by:

to include two properties added to the Rural Town Land Use by the Growth

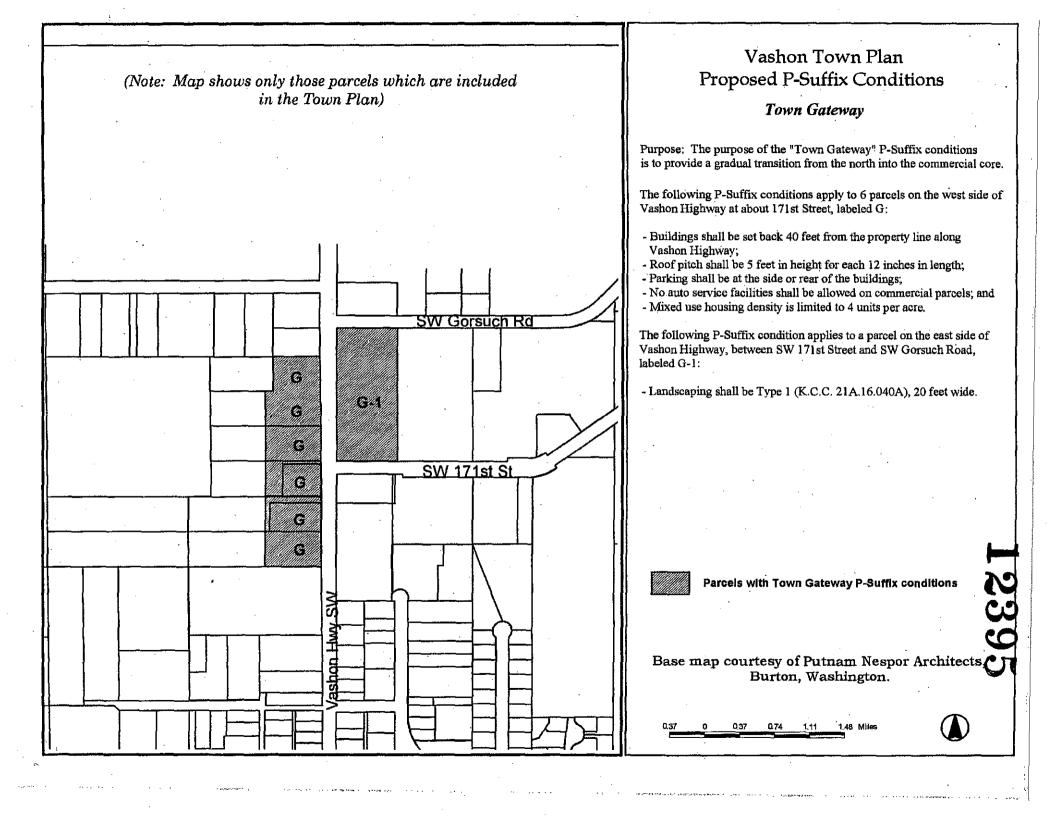
Management, Housing and Environment Committee (see attached map of Town

Gateway area).

July 15, 1996

**Rationale:** The Growth Management, Housing and Environment Committee added back to the Rural Town two properties at the northwest boundary which had been proposed to be deleted by the Vashon Town Plan Committee. These properties would logically fit in the Town Gateway area.

d



ASSED 9-0 RM	K, PVR, CS, LP excu		
•		V	ТР
		Amen	dme
		#	4
		$\wedge$	
July 15, 1996	Introduc	red by:	
		Chris Vance	true
AMENDMENT T	O THE VASHON TOWN F	Ι ΔΝ ΔΡΕΛ ΖΟΝΙΝΟ	
•			
Amend the Vashon	Town Plan Area Zoning by	deleting the current Attachmen	nts 2f a
20 relating to rest	ricted uses for Community I	Business and Industrial zoned pr	onertie
		·	-
respectively, and re	eplacing them with the Attac	hments 2f and 2g dated 7/11/96	5.
		· · ·	
		•	
		splay the restricted uses under l	
the present King Conditions of this (	ounty Code, Title 21A.08 a Chapter apply. The revised	nd clarify that the Development format and introductory langua	ge will
the present King Conditions of this (	ounty Code, Title 21A.08 a Chapter apply. The revised	nd clarify that the Development	ge will
the present King Conditions of this (	ounty Code, Title 21A.08 a Chapter apply. The revised	nd clarify that the Development format and introductory langua	ge will
the present King Conditions of this (	ounty Code, Title 21A.08 a Chapter apply. The revised	nd clarify that the Development format and introductory langua	ge will

G:\judy vtp5 7:57 AM 7/11/96

#### VS-P29: Vashon Town Plan – Restricted Used for CB Zoned Properties

Restricted Uses for Community Business-Zoned Properties - P-suffix condition (Source: Vashon Town Plan - Ordinance 12395, August 12, 1996, as amended)

Property with Community Business zoning shall be restricted to the following specific land uses as set forth in Chapter K.C.C. 21A.08.

For any use requiring a Conditional Use Permit that is located on property listed by the Washington State Department of Ecology as a known or suspected contaminated site, the Conditional Use Permit shall be conditioned to ensure that the property owner obtains and submits a No Further Action letter for the subject property or demonstrates that timely progress is being made toward obtaining a No Further Action letter. If the property owner does not demonstrate timely progress towards obtaining a No Further Action of the Conditional Use Permit.

Residential Land Uses

DWELLING UNITS, TYPES: Townhouse; Apartment\*\*.

GROUP RESIDENCES: Community residential facility -I; Community residential facility - II; Senior citizen assisted housing.

ACCESSORY USES: Home occupation.

TEMPORARY LODGING: Hotel/Motel, Bed and breakfast guesthouse.

**Recreational/Cultural Land Uses** 

PARK/RECREATION: Park

AMUSEMENT/ENTERTAINMENT: Theater, Plays/Theatrical production, Bowling center, Sports club.

CULTURAL: Library, Museum, Arboretum, Conference Center

General Services Land Uses

PERSONAL SERVICES: General Personal Service; Funeral Home/Crematory; Day care I; Day care II; Veterinary Clinic; Automotive repair; Miscellaneous repair; Churches, synagogue, temple; Social Services; Kennel or Cattery.

HEALTH SERVICES: Office/Outpatient Clinic; Nursing and personal care facilities; Hospital; Medical/Dental Lab.

EDUCATION SERVICES: Secondary or High School; Specialized Instruction School; Interim Recycling Facility.

Government/Business Service Land Uses

GOVERNMENT SERVICES: Public agency or utility office; Police Facility; Utility Facility; Private Stormwater Management Facility.

BUSINESS SERVICES: Individual Transportation and Taxi; Trucking and courier Service; Self-service Storage; Passenger Transportation Service; Telegraph and other Communications (excluding towers); General Business Service; Professional Office; Miscellaneous Equipment Rental; Automotive Parking; Commercial/Industrial Accessory Uses (Administrative. offices, employee exercise & food service facilities, storage of agricultural raw materials or products manufactured on site, owner/caretaker residence, grounds maintenance).

Retail/Wholesale Land Uses

Building, Hardware and Garden Materials; Department and Variety Store; Food Stores; Auto Supply Stores; Apparel and Accessory Stores; Furniture and Home Furnishings Stores; Eating and Drinking Places; Drug Stores; Liquor Stores; Uses Goods: Antiques/Secondhand Shops; Sporting Goods and related Stores; Book, Stationery, Video and Art Supply Stores; Jewelry Stores; Hobby, Toy Game Shops; Photographic and Electronic Shops; Fabric Shops; Florist Shops; Personal Medical Supply Stores; Pet Shops.

Recreational marijuana retailer, subject to K.C.C21A.08.070 and applicable state law. <u>Manufacturing Land Uses</u>

Recreational marijuana processor I, subject to K.C.C.21A.08.080 and applicable state law.

Printing and Publishing.

Resource land uses

Recreational marijuana producer, subject to K.C.C.21A.08.090 and applicable state law. Regional Land Uses

Wastewater Treatment Facility; Transit Park and Ride Lot.

\*\*Residential density for mixed use development in Community Business zone shall not exceed eight units per acre.

VS-P30: Vashon Town Plan – Restricted Uses for I Zoned Properties

Property with Industrial zoning shall be restricted to the following specific land uses as set forth in Chapter K.C.C. 21A.08.

For any use requiring a Conditional Use Permit that is located on property listed by the Washington State Department of Ecology as a known or suspected contaminated site, the Conditional Use Permit shall be conditioned to ensure that the property owner obtains and submits a No Further Action letter for the subject property or demonstrates that timely progress is being made toward obtaining a No Further Action letter. If the property owner does not demonstrate timely progress towards obtaining a No Further Action of the Conditional Use Permit.

Recreational/Cultural Land Uses

PARKS/RECREATION: Park, Campgrounds

AMUSEMENT/ENTERTAINMENT: Theater

General Services Land Uses

PERSONAL SERVICES: Veterinary Clinic; Automotive repair; Automotive Service;

Miscellaneous repair; Artist Studios.

HEALTH SERVICES: Office/Outpatient Clinic; Medical/Dental Lab.

EDUCATION SERVICES: Vocational School; Specialized Instruction School.

Government/Business Service Land Uses

GOVERNMENT SERVICES: Utility Facility; Private Stormwater Management Facility.

BUSINESS SERVICES: Construction and Trade; Trucking and courier Service; Selfservice Storage; Freight and Cargo Service; Automotive Parking; Research, Development and Testing; Commercial/Industrial Accessory Uses (Administrative. offices, employee exercise & food service facilities, storage of agricultural raw materials or products manufactured on site, owner/caretaker residence, grounds maintenance).

Retail/Wholesale Land Uses

Motor Vehicle and Boat Dealers; Gasoline Service Stations; Fuel Dealers.

Manufacturing Land Uses

Food and Kindred Products; Apparel and other Textile Products; Wood Products, Furniture and Fixtures; Printing and Publishing; Fabricated Metal Products; Industrial and Commercial Machinery; Computer and Office Equipment; Electronic and other Electric Equipment; Measuring and Controlling Instruments; Miscellaneous Light Manufacturing; Movie Production/Distribution.

Recreational marijuana processor II, subject to K.C.C 21A.08.080 and applicable state law.

#### **Resource** Land Uses

Recreational marijuana producer, subject to K.C.C.21A.08.090 and applicable state law. AGRICULTURE: Growing and Harvesting Crops; Raising Livestock and Small Animals, excluding feed lots and auctions.

FORESTRY: Growing and Harvesting Forest Products.

FISH AND WILDLIFE MANAGEMENT: Hatchery/Fish Preserve; Aquaculture. Regional Land Uses

Public Agency Training Facility; Municipal Water Production; Transit Bus Base.

CV - Do Pass PASSED 9-0 RMK, PVR, CS, LP excused

> VTP Amendment #5 U.Vam Chris Vance


12395

July 15, 1996

Introduced by:

AMENDMENT TO THE VASHON TOWN PLAN AREA ZONING 1 2 Amend the Vashon Town Plan Area Zoning, Attachment 2 to Proposed 3 Ordinance 96-434 to include an index of materials as follows: 4 Vashon Town Planning Area - Proposed Zoning (with P-Suffix conditions) 5 1. 2. Potential Zoning on R-8 zoned properties 6 3. Town Gateway - P-Suffix Conditions 7 4. Town Core - P-Suffix Conditions 8 5. Notable Trees - P-Suffix Conditions 9 10 6. Restricted Uses for Community Business-Zoned Properties 7. **Restricted Uses for Industrial-Zoned Properites** 11 12. 13 14 15 Rationale: The Prosecutor's Office recommended that this technical change be made to clarify the contents of the Attachment 2, Vashon Town Plan Area Zoning. 16

CV - Do Pass PASSED 9-0 RMK, PVR, CS, LP excused



12395

Chris Vance

July 15, 1996

Vashon Town Planning Area Zoning

Amend Attachment 2 to Proposed Ordinance 96-434, Notable Trees P-Suffix Conditions

Introduced by:

by replacing the current Figure 6 with Figure 6-R, attached.

7 8 9

1

2

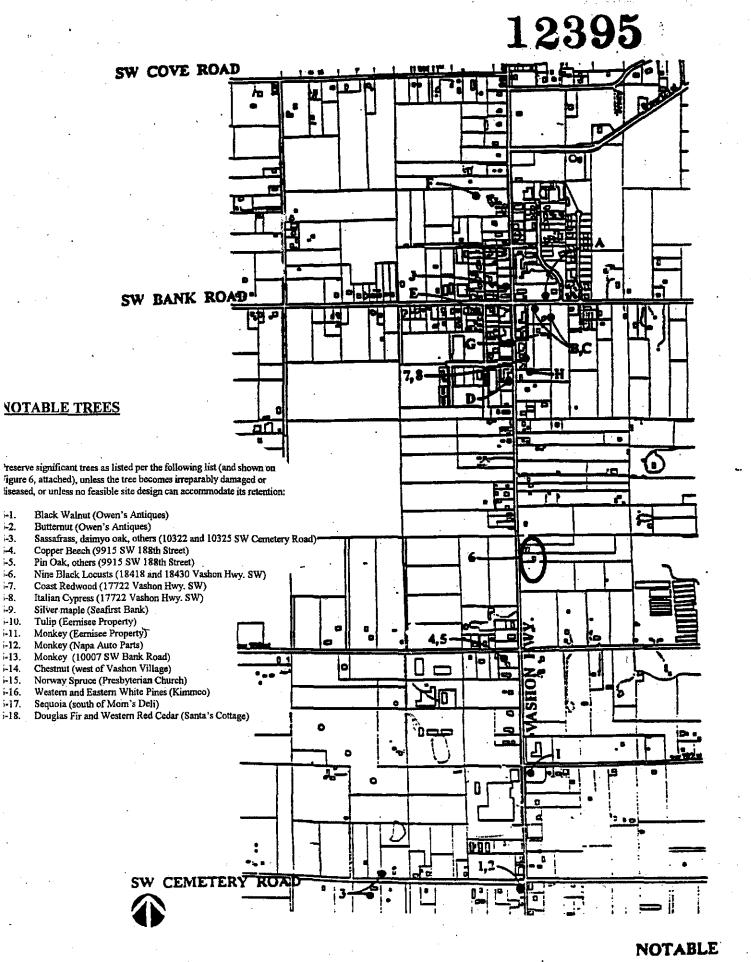
3

4

5

6

**<u>Rationale:</u>** The Growth Management, Housing and Environment Committee approved the content of the P-Suffix Condition regarding Notable Trees. Staff has now revised Figure 6 to reflect this Committee action.



Vashon Town Plan

TREES FIGURE 6 R CV - Do Pass PASSED 9-0 RMK, PVR, CS, LP excused

> VTP Amendment #7

Greg Nickels

12395

July 15, 1996

1 2

3

4

5 6 7

8 9 10

11

20 21 22

23 24

25

Introduced By:

### AMENDMENT TO THE VASHON TOWN PLANNING PROPOSED ZONING-

Amend the Vashon Town Plan Proposed Zoning, Attachment 2 to Proposed Ordinance 96-434, by adding the following footnote to the allowed uses listed on Attachment 2f:

DWELLING UNITS, TYPES: Townhouse; Apartment\*\*

\*\*Residential density for mixed use development in Community Business zone shall not exceed eight units per acre.

#### **Rationale:**

This further amendment to the P-Suffix conditions for Community Business zoned property was developed in conjunction with the Vashon Town Plan Committee to insure densities in mixed use are consistent with the overall densities proposed for the Rural Town.